

OS reference: Eye level: 75.2 mAOD **Direction of view:** 52.5° Nearest turbine: 22494 m

Horizontal field of view: Principal distance: Paper size: Correct printed image size: 820 x 130 mm

90° (cylindrical projection) 522 mm 841 x 297 mm (half A1)

Canon EOS 5D Lens: Canon EF 50mm f/1.4 Camera height: 1.5 m Date and time: 29.10.2019 18:05

Figure: TA6.2-9b Viewpoint 15: A77 by Cairnpat Kilgallioch Extension © Crown copyright, All rights reserved (2019). Licence number 0100031673

	Contraction of the local data
	And the second second
	Terror Contraction of the second s
	And the second se
	the second s
	And the second s
Wireling drawing (Lighting Assessment)	

## Wireline drawing (Lighting Assessment)

 
 OS reference:
 205306 E 555861 N


 Eye level:
 75.2 mAOD

 Direction of view:
 52.5°
Nearest turbine: 22494 m

**Horizontal field of view:** 53.5° (planar projection) Principal distance: Paper size: Correct printed image size: 820 x 260 mm

812.5 mm 841 x 297 mm (half A1)

Camera:Canon EOS 5DLens:Canon EF 50mm f/1.4Camera height:1.5 m Date and time: 29.10.2019 18:05



and the second	
	View flat at a comfortable arm's length

Viewpoint 15: A77 by Cairnpat Kilgallioch Extension © Crown copyright, All rights reserved (2019). Licence number 0100031673

Photomontage (Lighting Assessment): 2000cd Intensity Lighting


 
 OS reference:
 205306 E 555861 N

 Eye level:
 75.2 mAOD
**Direction of view:** 52.5° Nearest turbine: 22494 m

**Horizontal field of view:** 53.5° (planar projection) Principal distance: Paper size: Correct printed image size: 820 x 260 mm

812.5 mm 841 x 297 mm (half A1)

Canon EOS 5D Camera: Lens: Canon EF 50mm f/1.4 Camera height: 1.5 m Date and time: 29.10.2019 18:05






Figure: TA6.2-9d Viewpoint 15: A77 by Cairnpat Kilgallioch Extension © Crown copyright, All rights reserved (2019). Licence number 0100031673

Photomontage (Lighting Assessment): 200cd Intensity Lighting

**OS reference:** 205306 E 555861 N Eye level: 75.2 mAOD **Direction of view:** 52.5° Nearest turbine: 22494 m

**Horizontal field of view:** 53.5° (planar projection) Principal distance: Paper size: Correct printed image size: 820 x 260 mm

812.5 mm 841 x 297 mm (half A1)

Camera: Canon EOS 5D Lens: Canon EF 50mm f/1.4 Camera height: 1.5 m Date and time: 29.10.2019 18:05






Figure: TA6.2-9e Viewpoint 15: A77 by Cairnpat Kilgallioch Extension © Crown copyright, All rights reserved (2019). Licence number 0100031673