

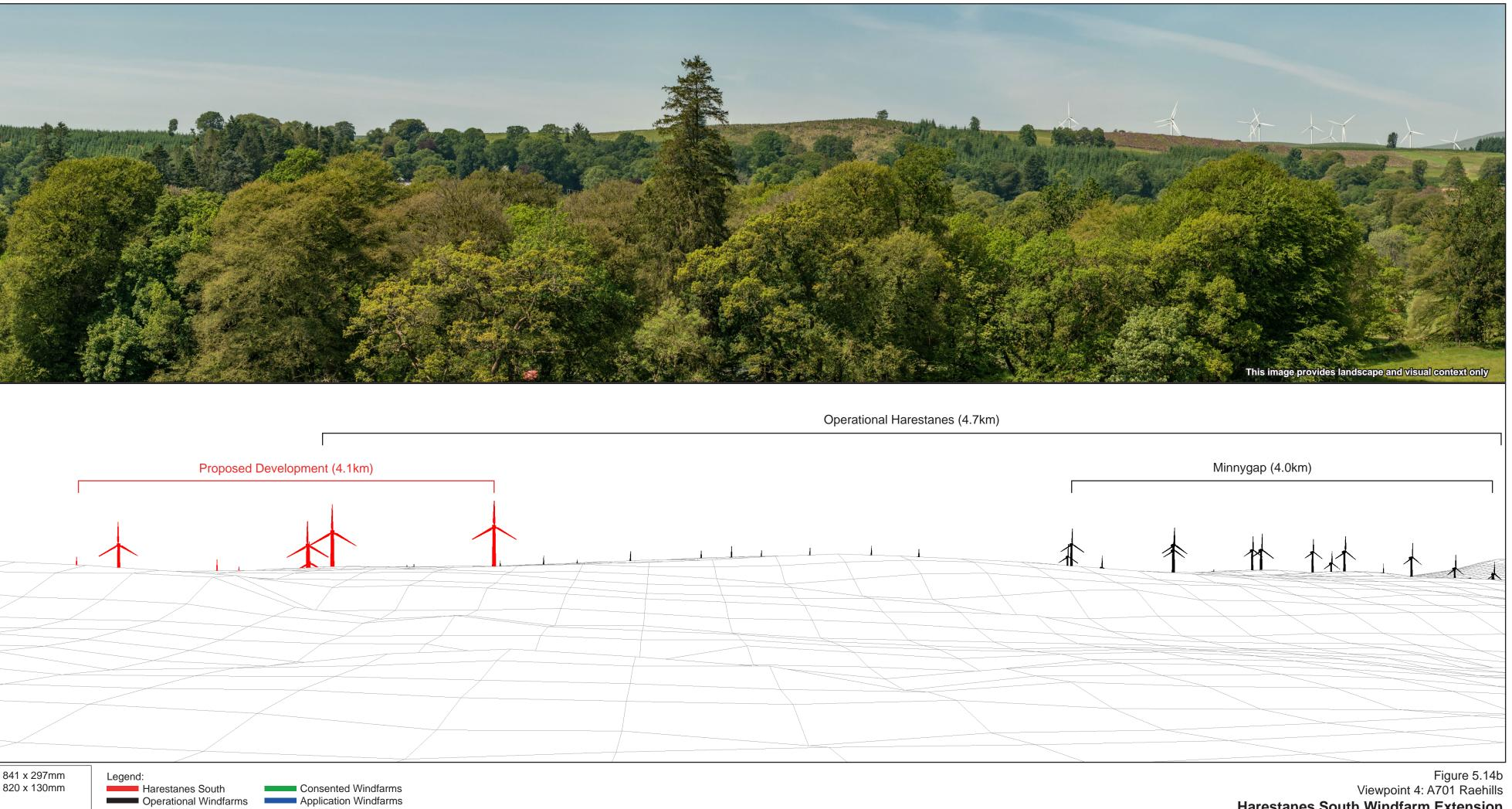



					/ / /	/
Akting view	tang vika					
stating Wow	entro view					
steg ter	teng ter					
		Existing View				







Harestanes South Windfarm Extension



	Met Mas	st				
5	2 1	6 4 8	7			
					1 1	
0						
		/				
				/		View flat at a comfortable arm's length
						Figure 5.14c

 Indicative position of low-intensity (32 candela) red lights, located on the turbine column at half the nacelle height Viewpoint 4: A701 Raehills Harestanes South Windfarm Extension



Viewpoint OS Grid Reference:307107, 594461Horizontal Field of View:53.5° (planar projection)Eye Level:149.5mNearest Turbine:4.15kmDirection of View:257°(centre of windfarm)Principal Viewing Distance812.5mm

Photographic Equipment:Nikon D750, 50mm LensPaper Size:841 x 297mmDate and Time Taken:25/06/2020, 12:29Image Size:820 x 260mmCamera Height:1.5m AGL1.5m AGL1.5m AGL

Figure 5.14d Viewpoint 4: A701 Raehills Harestanes South Windfarm Extension