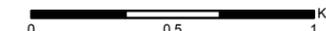


Legend

 Photo-panorama and Cumulative Wireline (90° HFOV)

© Crown Copyright 2021. All rights reserved.
Ordnance Survey Licence 0100031673.



Rev	Date	By	Comment
E	18/10/2021	MAL	Fifth Issue.
D	23/08/2021	MAL	Fourth Issue.
C	30/11/2020	PM	Third Issue.



Carrick Windfarm

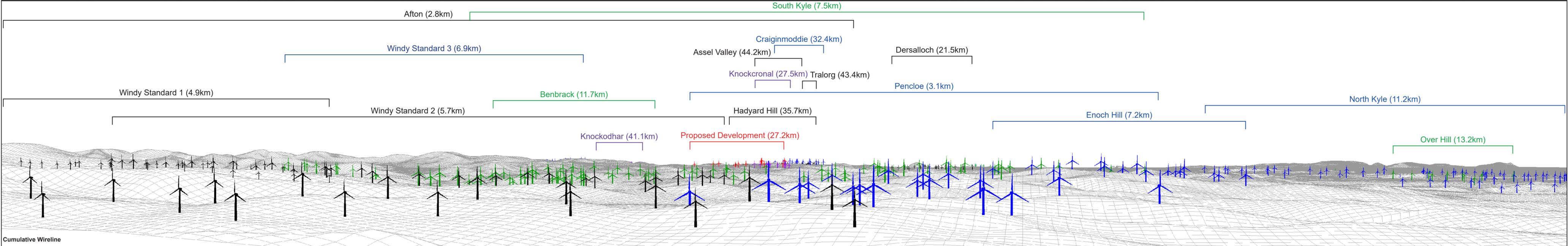
Figure 5.38a: Viewpoint 22 - Blackcraig Hill

Drg No	CARRICK_WSP_I_118
Rev	E
Date	21/10/2021
Scale	1:25,000 @ A3



Existing View

This image provides landscape and visual context only




Cumulative Wireline

Viewpoint OS Grid Reference: 264725, 606451	Horizontal Field of View: 90° (cylindrical projection)	Photographic Equipment: Nikon D750, 50mm Lens	Paper Size: 841 x 297mm
Eye Level: 695.5m	Nearest Turbine: 27.21km	Date and Time Taken: 19/09/2020, 10:37	Image Size: 820 x 130mm
Direction of View: 256°	Principal Viewing Distance: 812.5mm	Camera Height: 1.5m AGL	

Legend:		
■ Proposed Development	■ Consented Windfarms	■ Scoping Windfarms
■ Operational Windfarms	■ Application Windfarms	

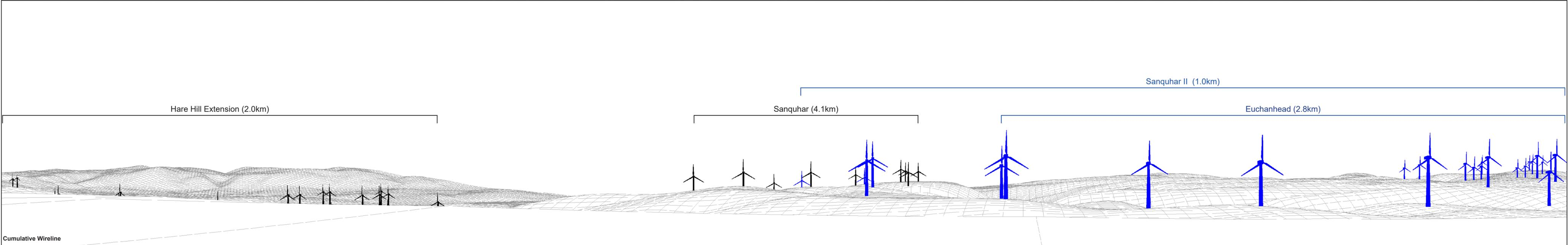
Figure 5.38b
Viewpoint 22: Blackcraig Hill
Carrick Windfarm



Viewpoint OS Grid Reference: 264725, 606451	Horizontal Field of View: 90° (cylindrical projection)	Photographic Equipment: Nikon D750, 50mm Lens	Paper Size: 841 x 297mm
Eye Level: 695.5m	Nearest Turbine: 27.21km	Date and Time Taken: 19/09/2020, 10:37	Image Size: 820 x 130mm
Direction of View: 346°	Principal Viewing Distance: 812.5mm	Camera Height: 1.5m AGL	

Legend:		
■ Proposed Development	■ Consented Windfarms	■ Scoping Windfarms
■ Operational Windfarms	■ Application Windfarms	

Figure 5.38c
Viewpoint 22: Blackcraig Hill
Carrick Windfarm



Viewpoint OS Grid Reference: 264725, 606451	Horizontal Field of View: 90° (cylindrical projection)	Photographic Equipment: Nikon D750, 50mm Lens	Paper Size: 841 x 297mm
Eye Level: 695.5m	Nearest Turbine: 27.21km	Date and Time Taken: 19/09/2020, 10:37	Image Size: 820 x 130mm
Direction of View: 076°	Principal Viewing Distance: 812.5mm	Camera Height: 1.5m AGL	

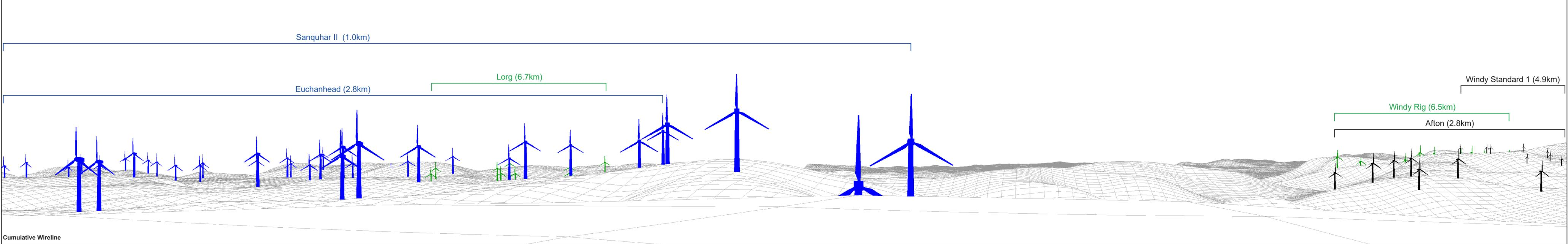
Legend:		
■ Proposed Development	■ Consented Windfarms	■ Scoping Windfarms
■ Operational Windfarms	■ Application Windfarms	

Figure 5.38d
Viewpoint 22: Blackcraig Hill
Carrick Windfarm



Existing View

This image provides landscape and visual context only



Cumulative Wireline

Viewpoint OS Grid Reference: 264725, 606451	Horizontal Field of View: 90° (cylindrical projection)	Photographic Equipment: Nikon D750, 50mm Lens	Paper Size: 841 x 297mm
Eye Level: 695.5m	Nearest Turbine: 27.21km	Date and Time Taken: 19/09/2020, 10:37	Image Size: 820 x 130mm
Direction of View: 166°	Principal Viewing Distance: 812.5mm	Camera Height: 1.5m AGL	

Legend:		
■ Proposed Development	■ Consented Windfarms	■ Scoping Windfarms
■ Operational Windfarms	■ Application Windfarms	

Figure 5.38e
Viewpoint 22: Blackcraig Hill
Carrick Windfarm