


# WIRELINE DRAWING

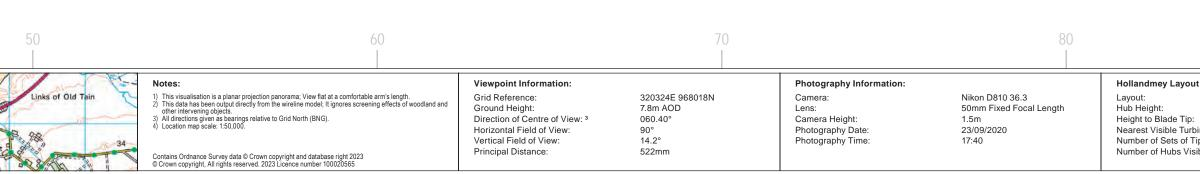
20 Hollandmey Renewable Energy Development	30	40	ter h
20	20	10	
Hoy - 27.6km			
			Taigh Na Muir Dunnet - 7.0k

Viewpoint 22: A836 East of Castletown Baseline & Cumulative Wireline: Panel 1





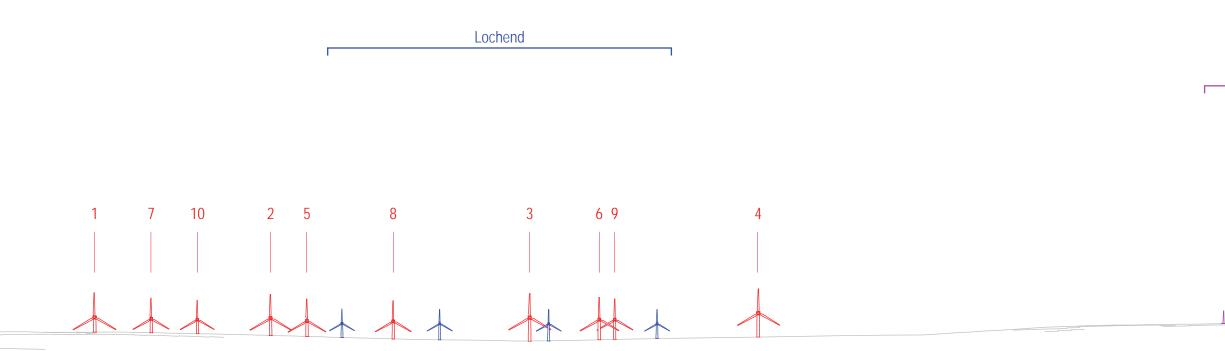




d - 7.6km , xm		Slickly	/ - 11.2km	
		1 1 1	J 1 J.	-
	E			
	90		100	
ut Information: hollandmey.wfl 84m t 149.9m bine: T1 @ 8314m Tips Visible: <sup>2</sup> 10 sible: <sup>2</sup> 10	Wireline Key: Proposed Development Operational / Under Construction Consented Application Submitted		Date July 2023 Image Size 820 x 130mm Paper Size 840 x 297mm 0163-NatureScot-visuals	By DT QA SPB Rev - 

WIRELINE DRAWING		
Hollandmey Renewable Energy Development		Quarryside
Figure : 7.35-NS-02-CU Viewpoint 22: A836 East of Castletown	K ScottishPower	Quarryside Hotel

Wireline Visualisation





 Notes:

 1) This visualisation is a planar projection panorama; View flat at a comfortable arm's length.

 2) This data has been output directly from the wireline model; It ignores screening effects of woodland and other intervening objects.

 3) All directions given as bearings relative to Grid North (BNG).

 4) Location map scale: 1:50,000.

Contains Ordnance Survey data © Crown copyright and database right 2023 © Crown copyright, All rights reserved. 2023 Licence number 100020565

# Viewpoint Information:

Grid Reference: Ground Height: Direction of Centre of View: <sup>3</sup> Horizontal Field of View: Vertical Field of View: Principal Distance: 320324E 968018N 7.8m AOD 082.40° 53.5° 18.2° 812.5mm

## Hollandmey Layout Information:

Layout: Hub Height: Height to Blade Tip: Nearest Visible Turbine: Number of Sets of Tips Visible: <sup>2</sup> Number of Hubs Visible: <sup>2</sup> hollandmey.wfl 84m 149.9m T1 @ 8314m 10 10

# VIEW FLAT AT A COMFORTABLE ARM'S LENGTH

Slickly

Wireline Key: Proposed Development Operational / Under Construction Consented		Date July 2023	By DT
		Image Size 820 x 130mm	QA SPB
		Paper Size 840 x 297mm	Rev -
	01	163-NatureScot-visuals	-cumulative-update.indd



Hollandmey Renewable Energy Development Figure : 7.35-NS-03-CU Viewpoint 22: A836 East of Castletown Photomontage Visualisation







### Notes:

This visualisation is a planar projection panorama; View flat at a comfortable arm's length.
 This data has been output directly from the wireline model; It ignores screening effects of wo other intervening objects.
 All directions given as bearings relative to Grid North (BNG).
 Location map scale: 1:50,000.

ains Ordnance Survey data © Crown copyright and database right 2023 wn copyright, All rights reserved. 2023 Licence number 100020565

### Viewpoint Information:

Grid Reference: Ground Height: Direction of Centre of View: <sup>3</sup> Horizontal Field of View: Vertical Field of View: Principal Distance:

320324E 968018N 7.8m AOD 082.40° 53.5° 18.2° 812.5mm

Photography Information: Camera: Lens: Camera Height: Photography Date: Photography Time:

Nikon D810 36.3 50mm Fixed Focal Length 1.5m 23/09/2020 17:40

## VIEW FLAT AT A COMFORTABLE ARM'S A SCREEN, ENLARGE TO FULL SCREEN NGTH THIS IMAGE ON GHI

#### Hollandmey Layout Information:

Layout: Hub Height: Height to Blade Tip: Nearest Visible Turbine: Number of Sets of Tips Visible: <sup>2</sup> Number of Hubs Visible: <sup>2</sup>

hollandmey.wfl 84m 149.9m T1 @ 8314m 10

Date	By
July 2023	DT
Image Size	QA
820 x 130mm	SPB
Paper Size	Rev
840 x 297mm	-
0163-NatureScot-visuals-cumulative-undate indd	