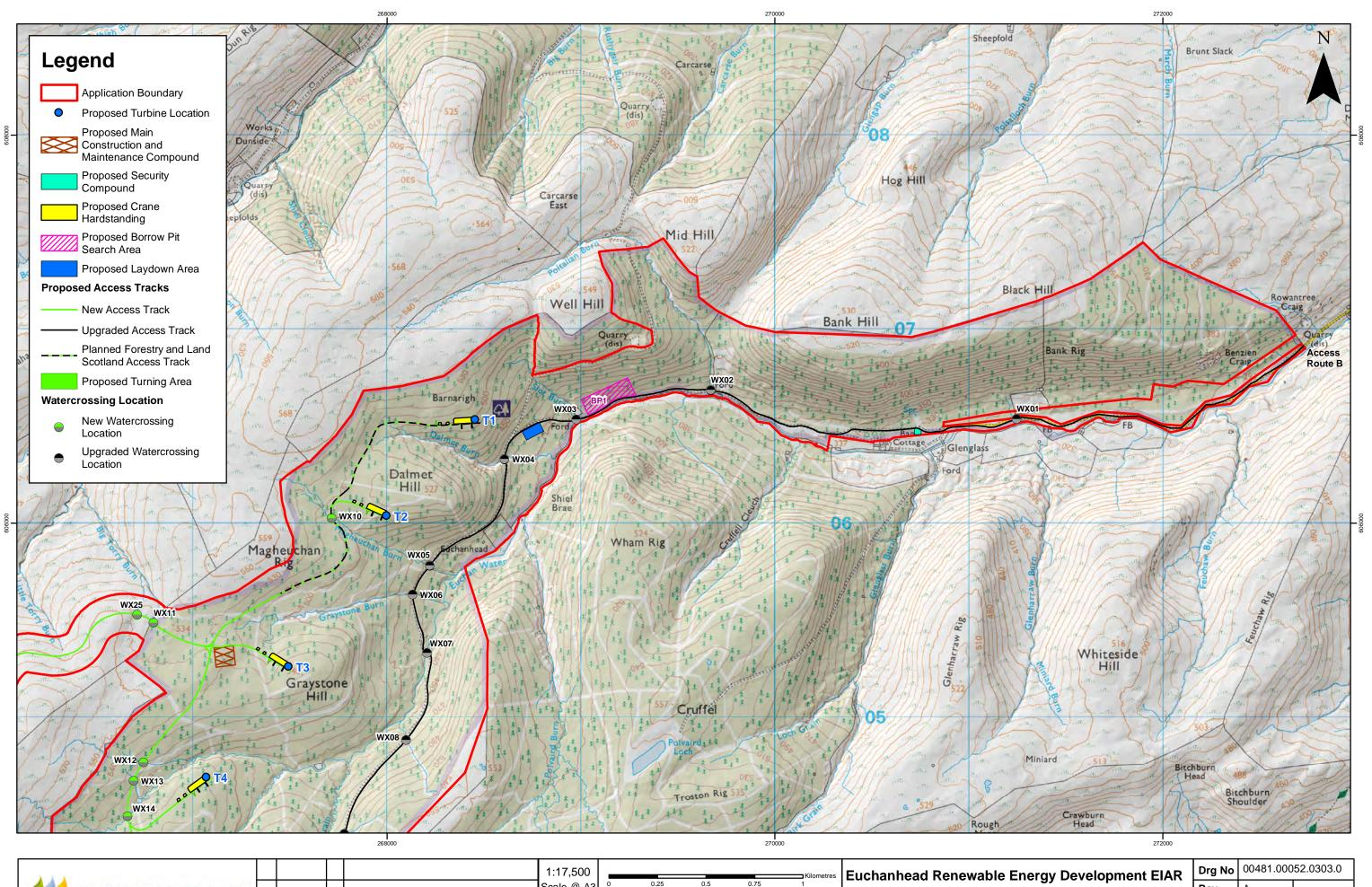
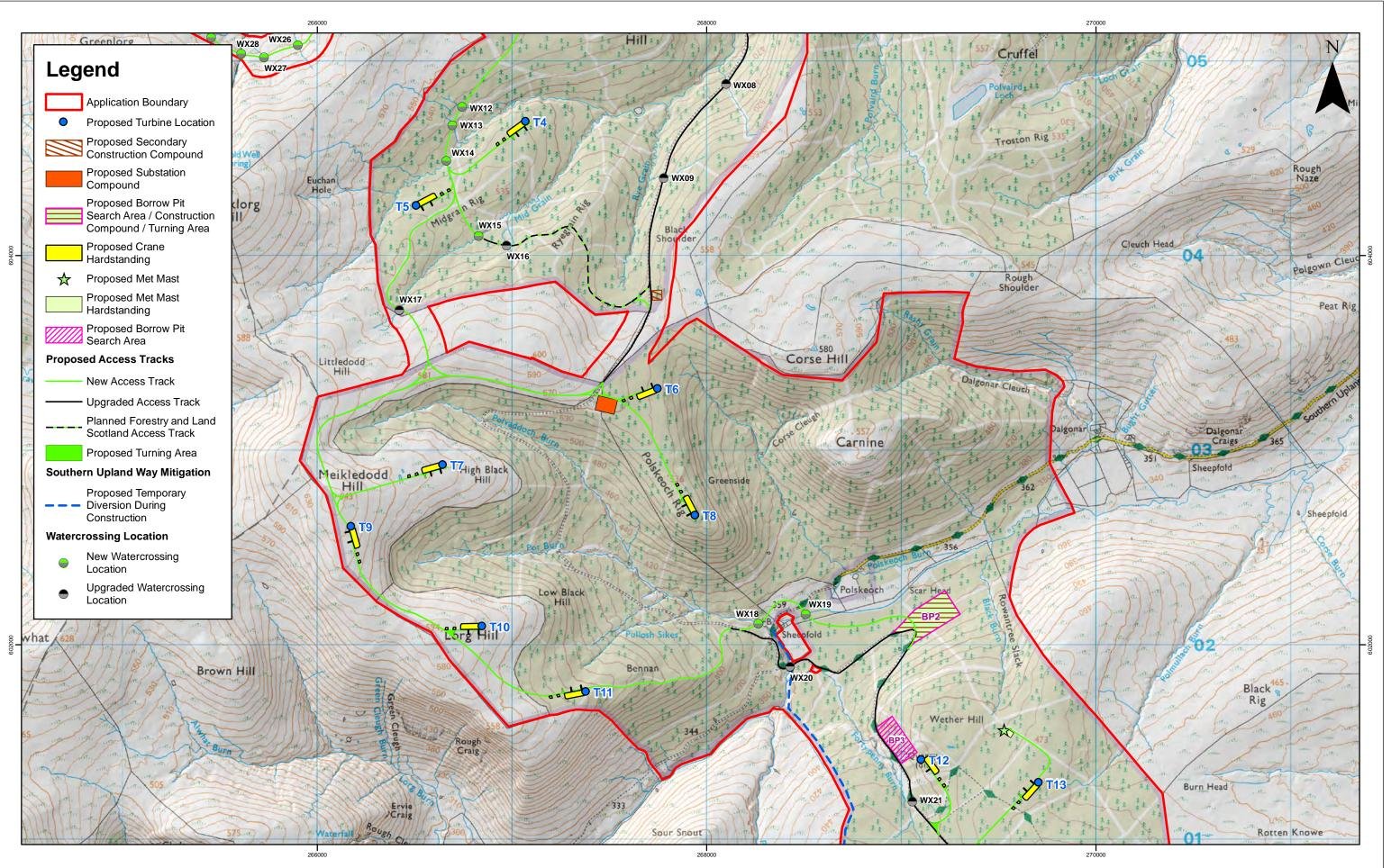


					1:70,000			i	Kilometres	Euchanhead Renewable Energy Development EIAR	Drg No	00481.000	052.0303.0
SCOTTISHPOWER					Scale @ A3	3 ⁰ ¹	2	3			Rev	A	Datum:
 RENEWABLES	А	13/10/20	8/10/20 AA First Issue	First Issue		© Crown Copyright 2019. All rights reserved.				Description of the Proposed Development Page 1 of 4	Date	13/10/20	OSGB36
	Rev	Date	Ву	Comment		Ordnance Survey Lice	ence 01000316	73.		Proposed Site Layout	Figure	3.1.1	Projection: TM

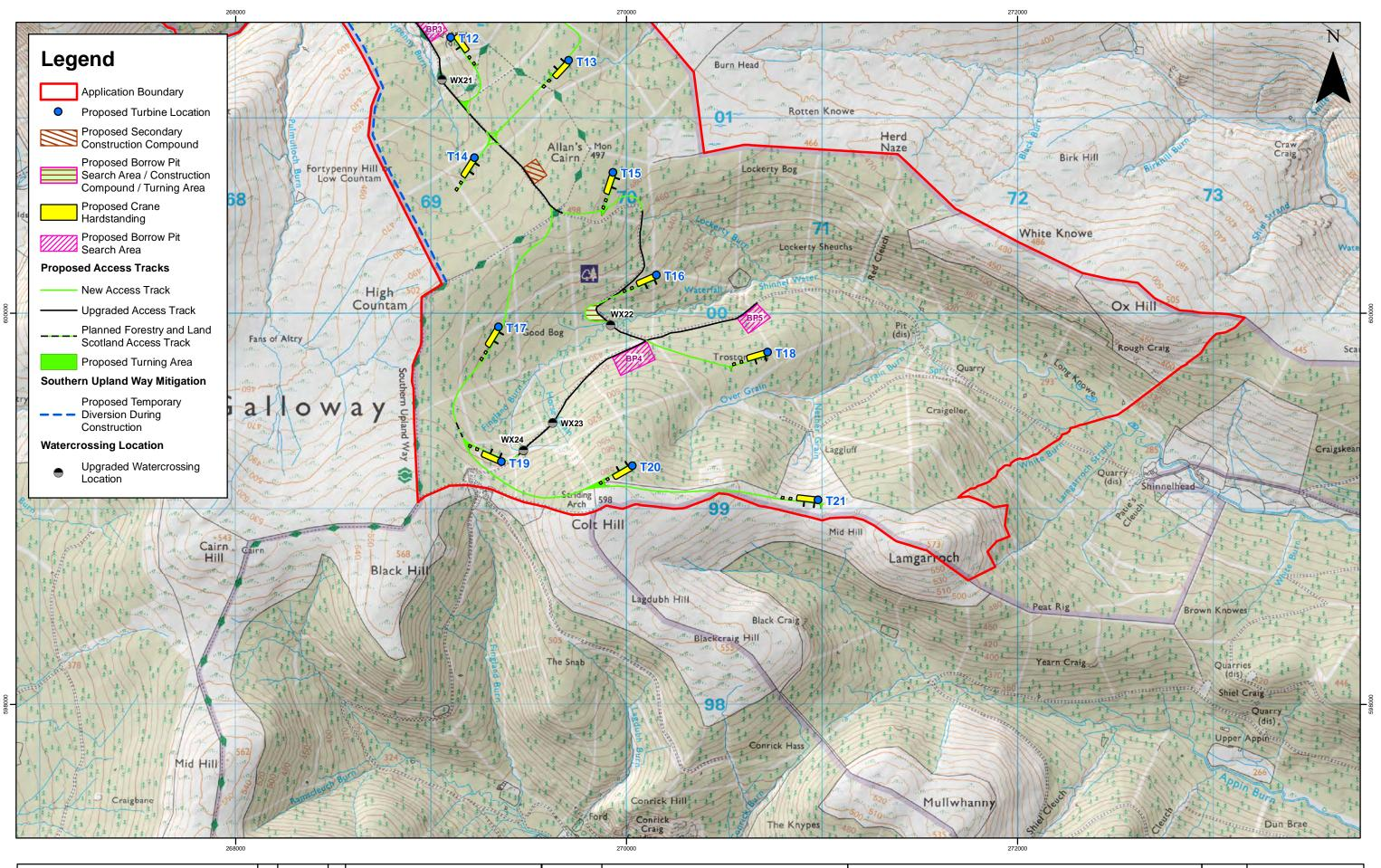


			1:17,500 Scale @ A3				Kilometro 1	Euchanhead Renewable Energy Development EIAR				
RENEWARIES	А	13/10/20	AA	First Issue					. All rights r			Description of the Proposed Development Page 2 of 4
	Rev	Date	Ву	Comment	Ordnance Survey Licence 0100031673.							Proposed Site Layout

Drg No	00481.000	52.0303.0				
Rev	А	Datum:				
Date	13/10/20	OSGB36 Projection: TM				
Figure	3.1.2					



						500 0 0.25 0.5 0.75 1 Kilometres Euchanhead Renewable Energy Develo	pment EIAR	Drg No	00481.000	052.0303.0
				20 AA		# AS		Rev	A	Datum:
	DENIEWARIES	А	13/10/20		First Issue	© Crown Copyright 2019. All rights reserved.	Page 3 of 4	Date	13/10/20	OSGB36
	KEINEVVABLES	Rev	Date By Comment Ordnance Survey Licence 0100031673. Proposed Site Layout		Figure	3.1.3	Projection: TM			



						1:17,500		İ			Kilometres	Euchanhead Renewable Energy Development EIAR	Drg No	00481.000)52.0303.0	
***								Scale @ A3	3 0	0.25 0.5	0.75	0.75 1		Rev	А	Datum:
			13/10/20	20 AA	First Issue						Description of the Proposed Development Page 4 of 4	Date	13/10/20	OSGB36		
	RENEWABLES		Proposed Site Layout	Figure 3.1.4	3.1.4	Projection: TM										