

East Anglia TWO Offshore Windfarm

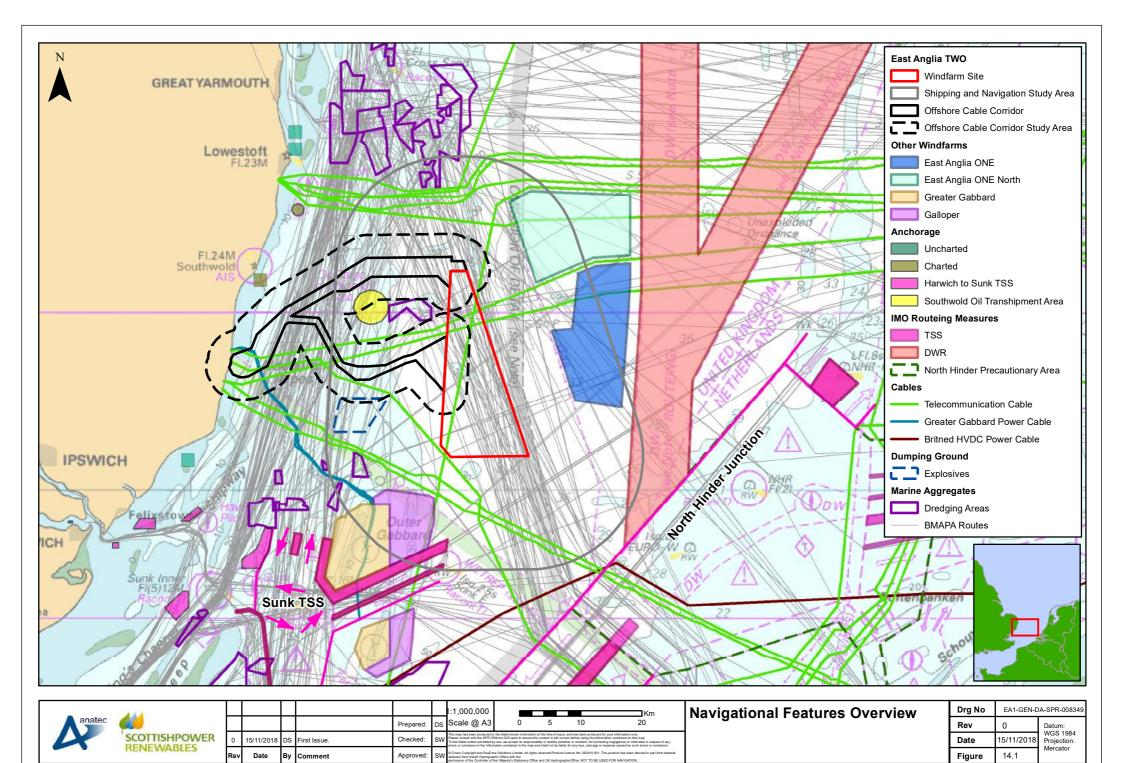
Chapter 14

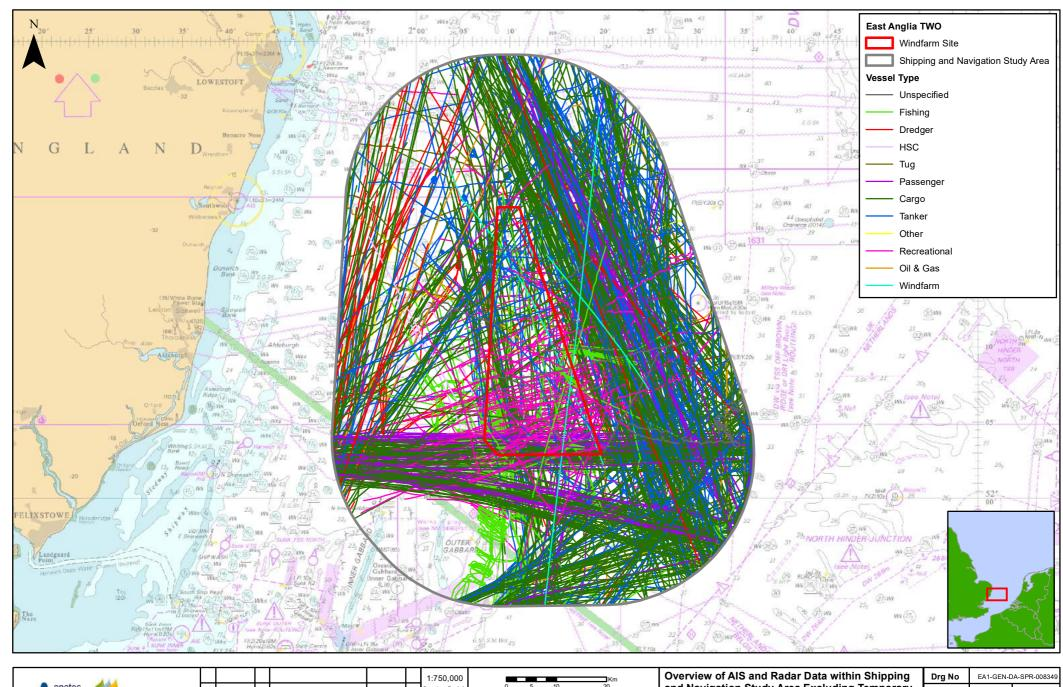
Shipping and Navigation

Figures

Preliminary Environmental Information Volume 2

This page is intentionally blank







	Rev
VER	0

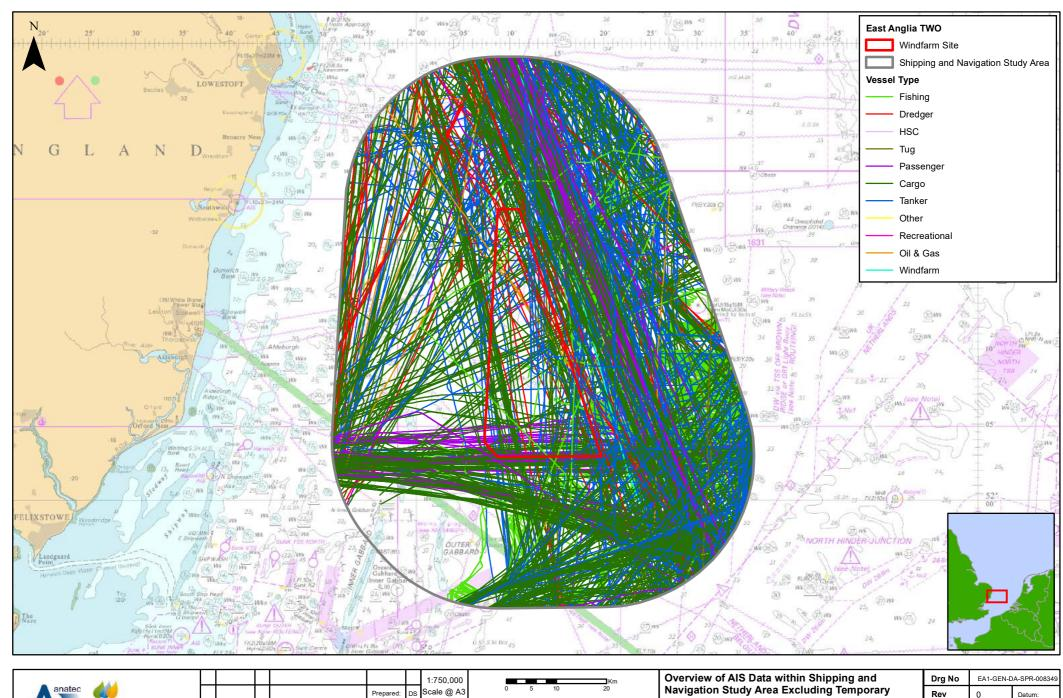
Rev	Date	Е
0	14/11/2018	

					1:750,000
			Prepared:	DS	Scale @ A
/11/2018	DS	First Issue.	Checked:	sw	This map has been produ Please consult with the Si To the fullest extent permi errors or omissions in the
		· ·			0.0



Overview of AIS and Radar Data within Shipping and Navigation Study Area Excluding Temporary Tracks (14 Days Summer 2017)

	Drg No	EA1-GEN-DA-SPR-008349					
<i>'</i>	Rev	0	Datum:				
	Date	14/11/2018					
	Figure	14.2	Mercator				

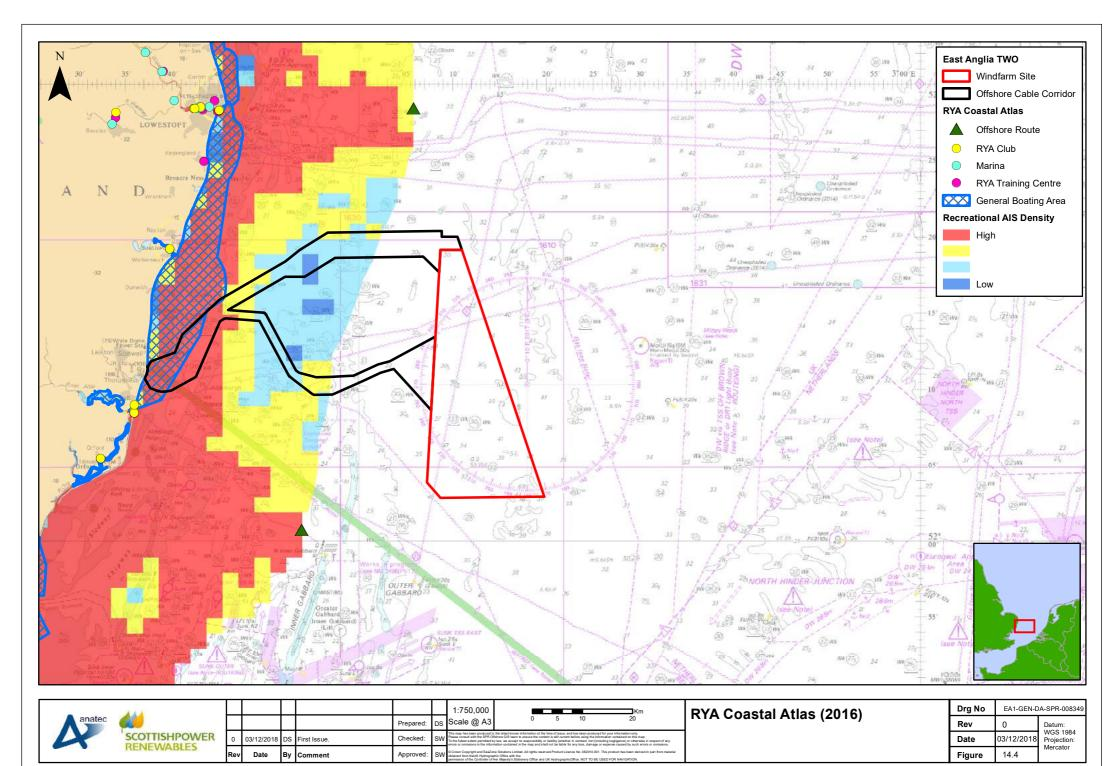


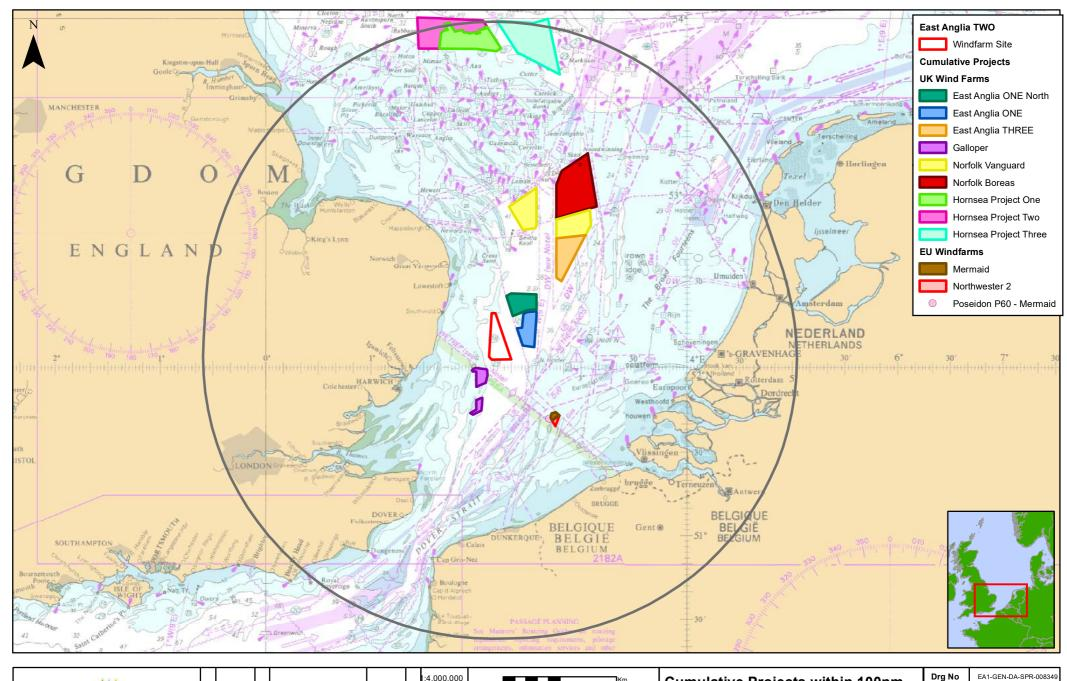
SCOTTISHPOWER RENEWABLES Date

Scale @ A3 Prepared: 14/11/2018

Tracks (14 Days Winter 2017)

Drg No	EA1-GEN-DA-SPR-008349			
Rev	0	Datum:		
Date	14/11/2018			
Figure	14.3	Mercator		







						1:4,000,000			30	60	Km
				Prepared:	DS	Scale @ A3		U	30	00	120
0	14/11/2018	DS	First Issue.	Checked:	SW	This map has been produced to Please consult with the SPR Of To the fullest extent permitted b errors or omissions in the inform	fishore GIS team to vilaw, we accept no	ensure the cont responsibility of	ent is still curren r liability (wheth-	nt before using the informat er in contract, tort (includin	your information only. tion contained on this map. g negligence) or otherwise in resp pense caused by such errors or or
Rev	Date	Ву	Comment	Approved:	SW	© Crown Copyright and SeaZor obtained from theUK Hydrograp permission of the Controller of I	ne Solutions Limited phic Office with the Her Majesty's Station	. All rights reser nery Office and	wed Product Lio	ence No. 082010.001. This	a product has been derived in part D FOR NAVIGATION.

Cumulative Projects within 100nm	D
Cumulative Projects within 100mm	R
	D

	Drg No	EA1-GEN-DA-SPR-008			
-	Rev	0	Datum:		
	Date	14/11/2018			
	Figure	14.5	Mercator		

This page is intentionally blank