

East Anglia ONE North Offshore Windfarm

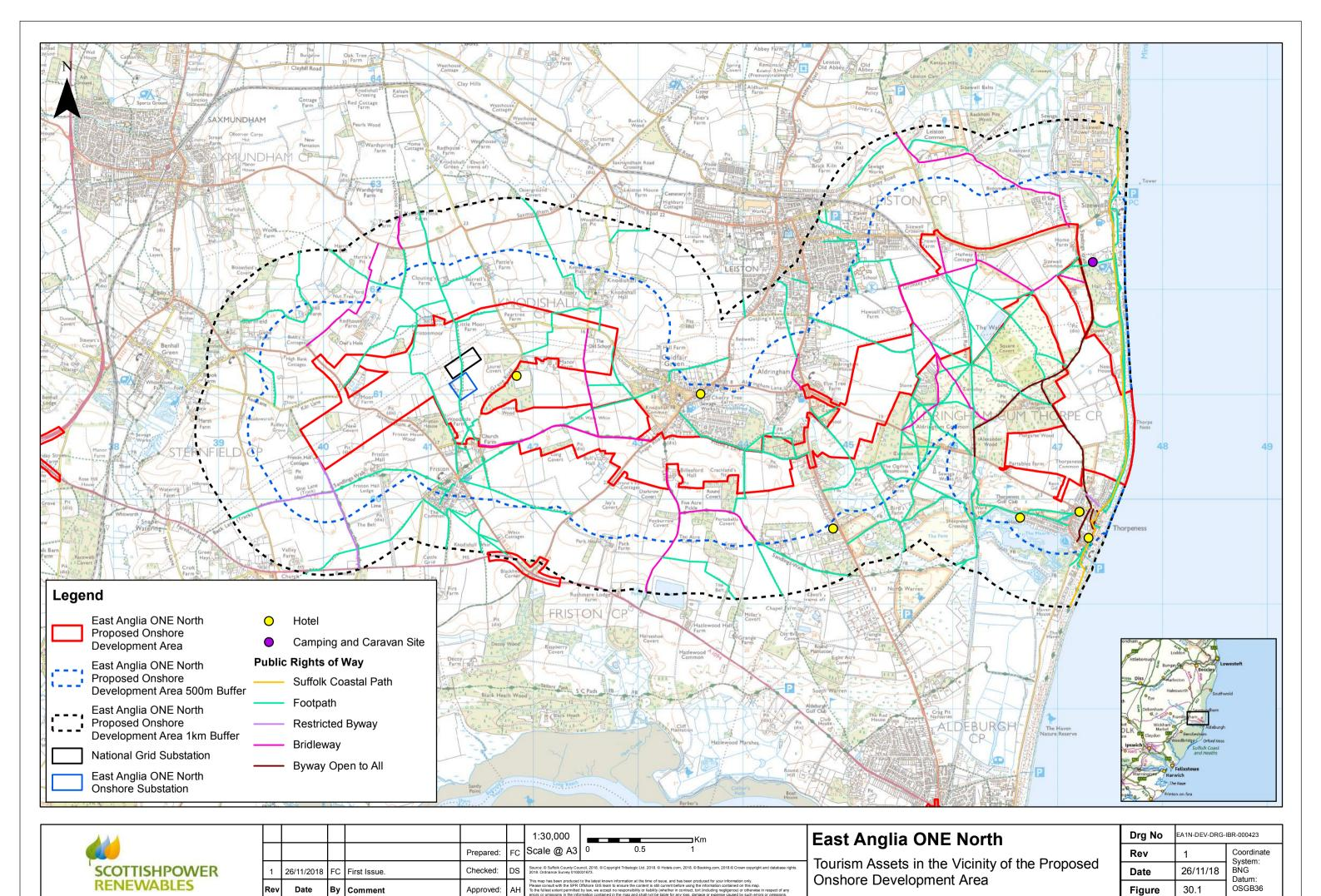
Chapter 30

Tourism, Recreation and Socio- Economics

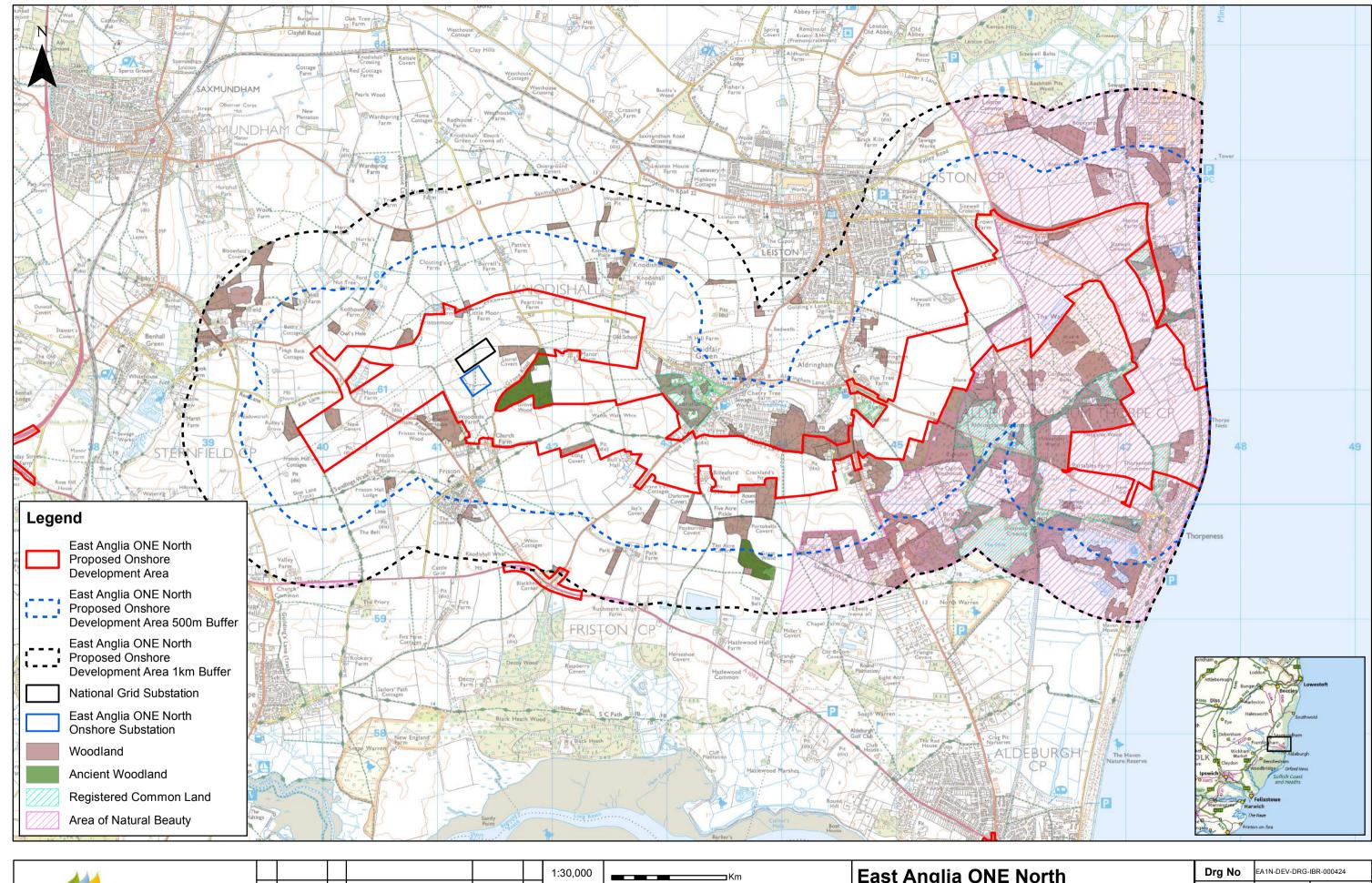
Figures

Preliminary Environmental Information Volume 2

This page is intentionally blank



D/Box Sync\PB4842 EA 1N and 2\PB4842 EA 1N and 2 TeamlE. TECHNICAL DATAIE03 GIS\EA1N\Figures\PEIR\Chapter 30_Tourism&SocialEc\Fig. 30_1_EA1N_Tourism&Sests RH_2018112	26.mxd
, , , , , , , , , , , , , , , , , , , ,	





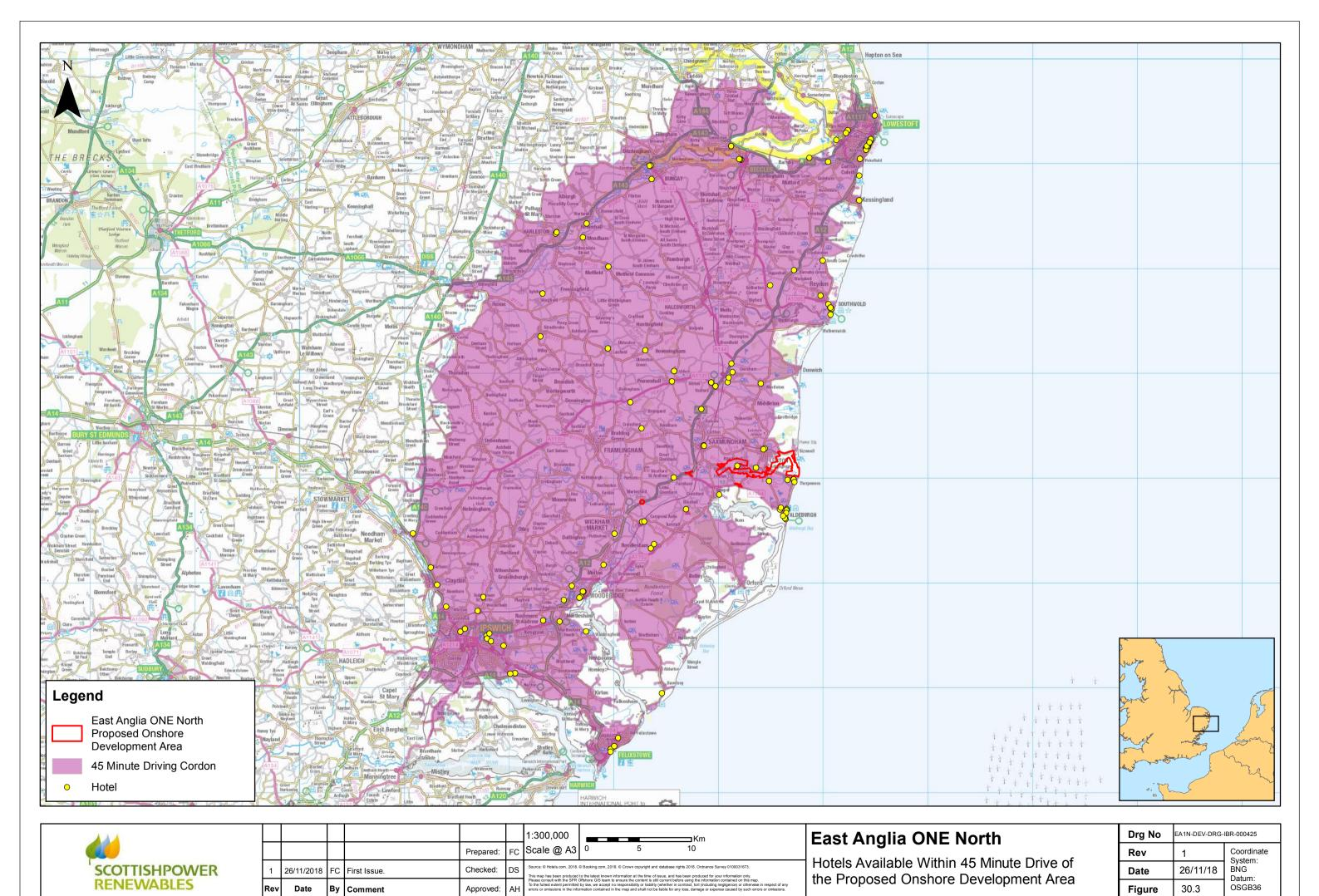
ev	Date	Ву	Comment	Approved:	АН
1	26/11/2018	FC	First Issue.	Checked:	DS
				Prepared:	FC

1:30,000 Scale @ A3	0	0.5	Km		
Source: © Natural England, 20 Ordnance Survey 0100031673		is based on, information supplied b	oy the Forestry Commission ©	Crown copyright and database rights 2018.	-
Please consult with the SPR C To the fullest extent permitted	Offshore GIS team by law, we accep		nt before using the information ner in contract, tort (including		

East Anglia ONE North

Natural Assets in the Vicinity of the Proposed Onshore Development Area

Drg No	EA1N-DEV-DRG-	IBR-000424
Rev	1	Coordinate System:
Date	26/11/18	BNG Datum:
Figure	30.2	OSGB36



D:Box Sync\PB4842 EA 1N and 2\PB4842 EA 1N and 2 Team\E. TECHNICAL DATA\E03 GIS\EA1N\Figures\PEIR\Chapter_30_Tourism&SocialEc\Fig_30_3_EA1N_Hotels_RH_20181126.mxd
--

