

East Anglia ONE North Offshore Windfarm

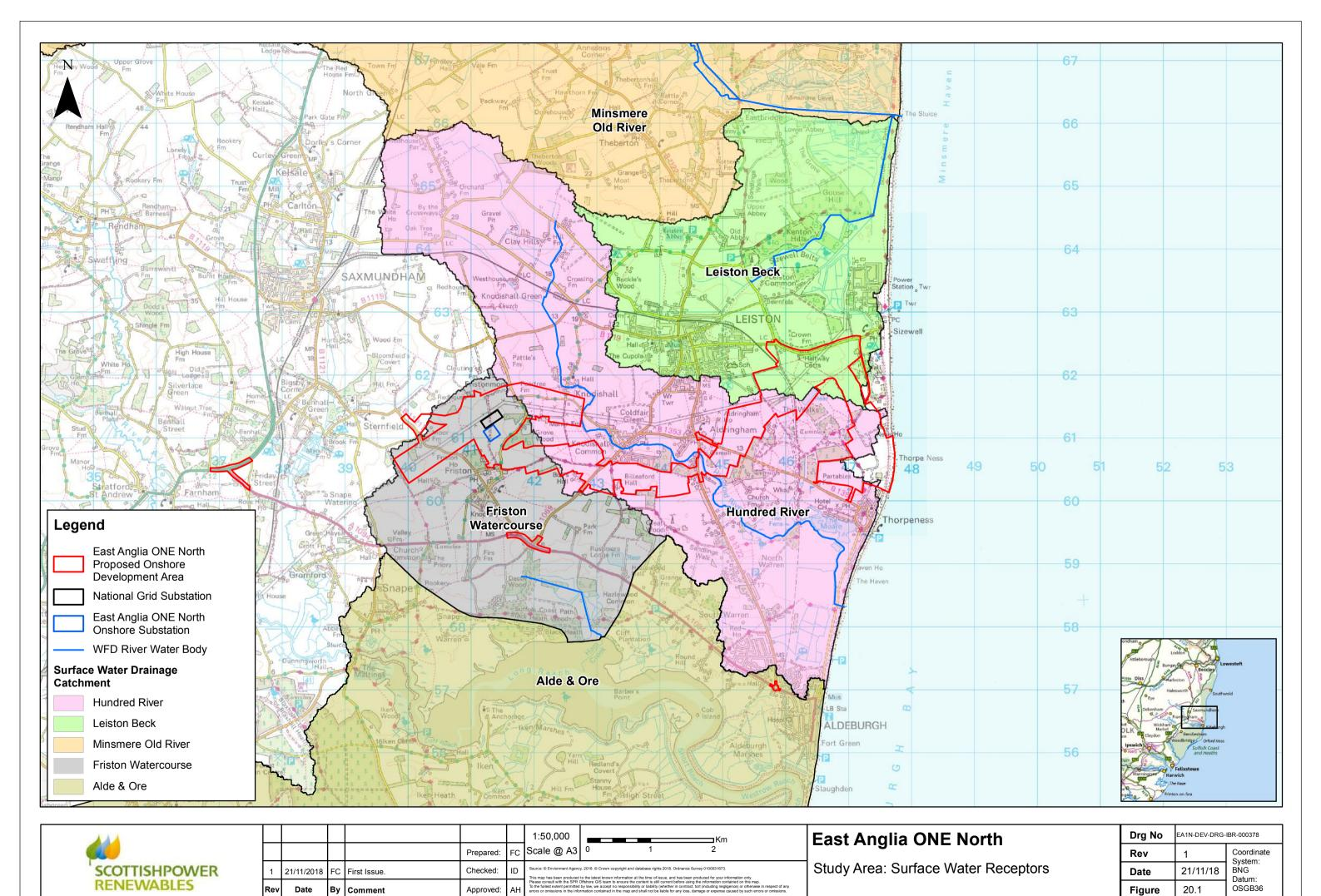
Chapter 20

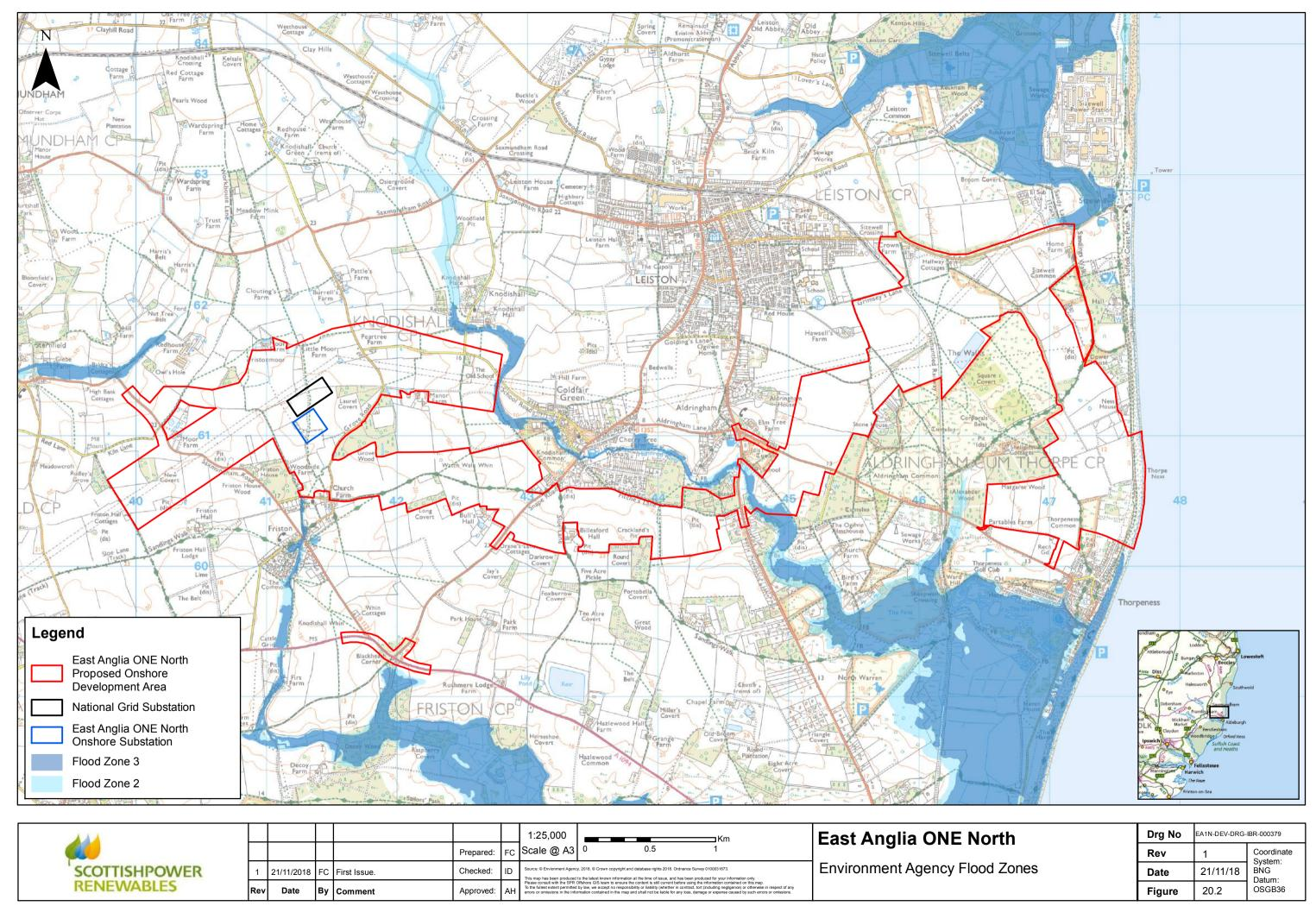
Water Resources and Flood Risk

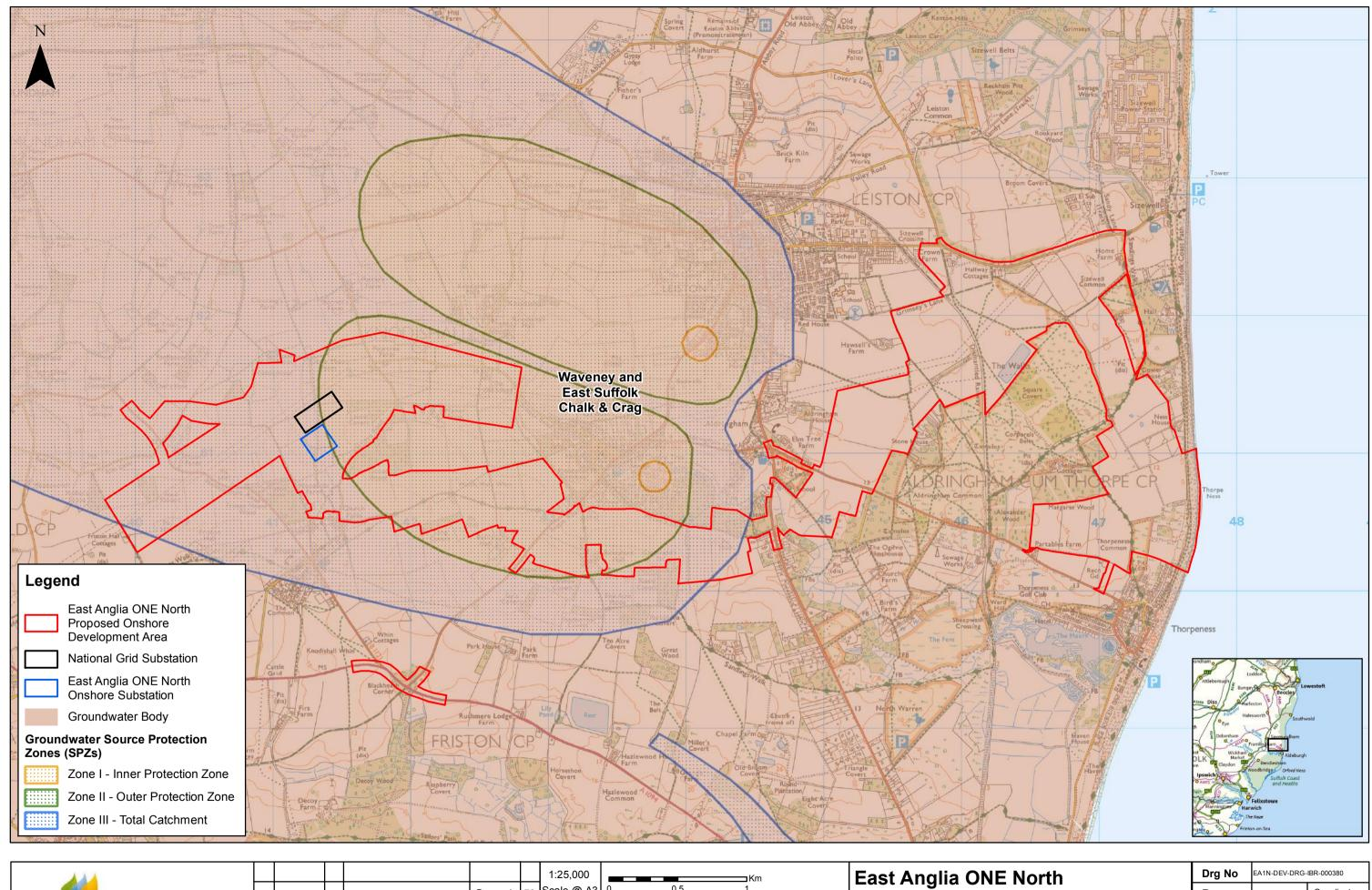
Figures

Preliminary Environmental Information Volume 2

This page is intentionally blank









ev	Date	Ву	Comment	Approved:	АН
1	21/11/2018	FC	First Issue.	Checked:	ID
				Prepared:	FC

1:25,000 cale @ A3	0	0.5	Km				
purce: © Environment Agency 2018. © Crown convright and database rights 2018. Ordnance Survey 0100031673							

	Drg No	EA1N-DEV-DRG-IBR-000380			
	Rev	1	Coordinate System:		
	Date	21/11/18	BNG Datum:		
	Figure	20.3	OSGB36		

Groundwater Receptors

This page is intentionally blank