

## East Anglia ONE North Offshore Windfarm

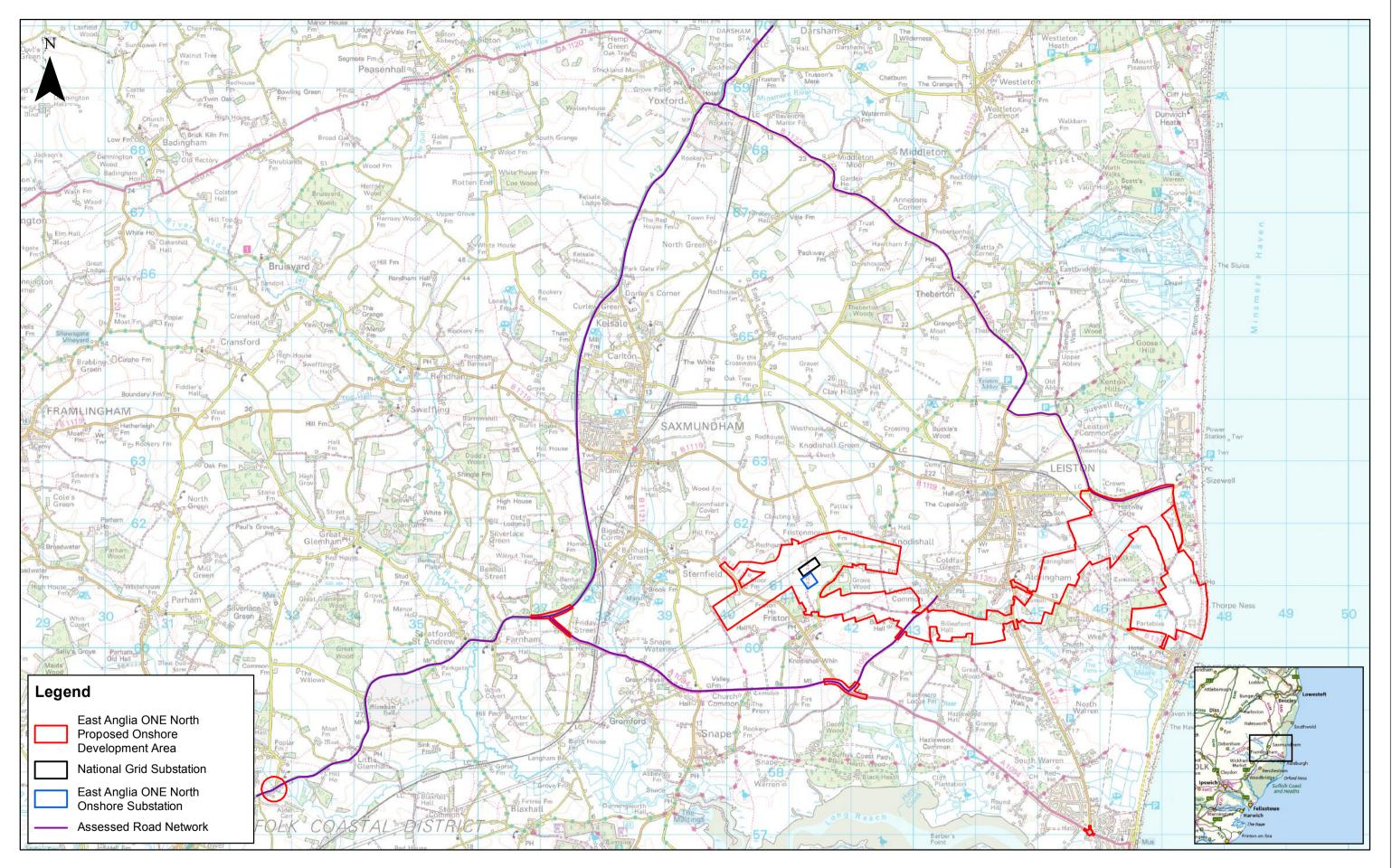
## Chapter 19 Air Quality

## **Figures**

Preliminary Environmental Information Volume 2

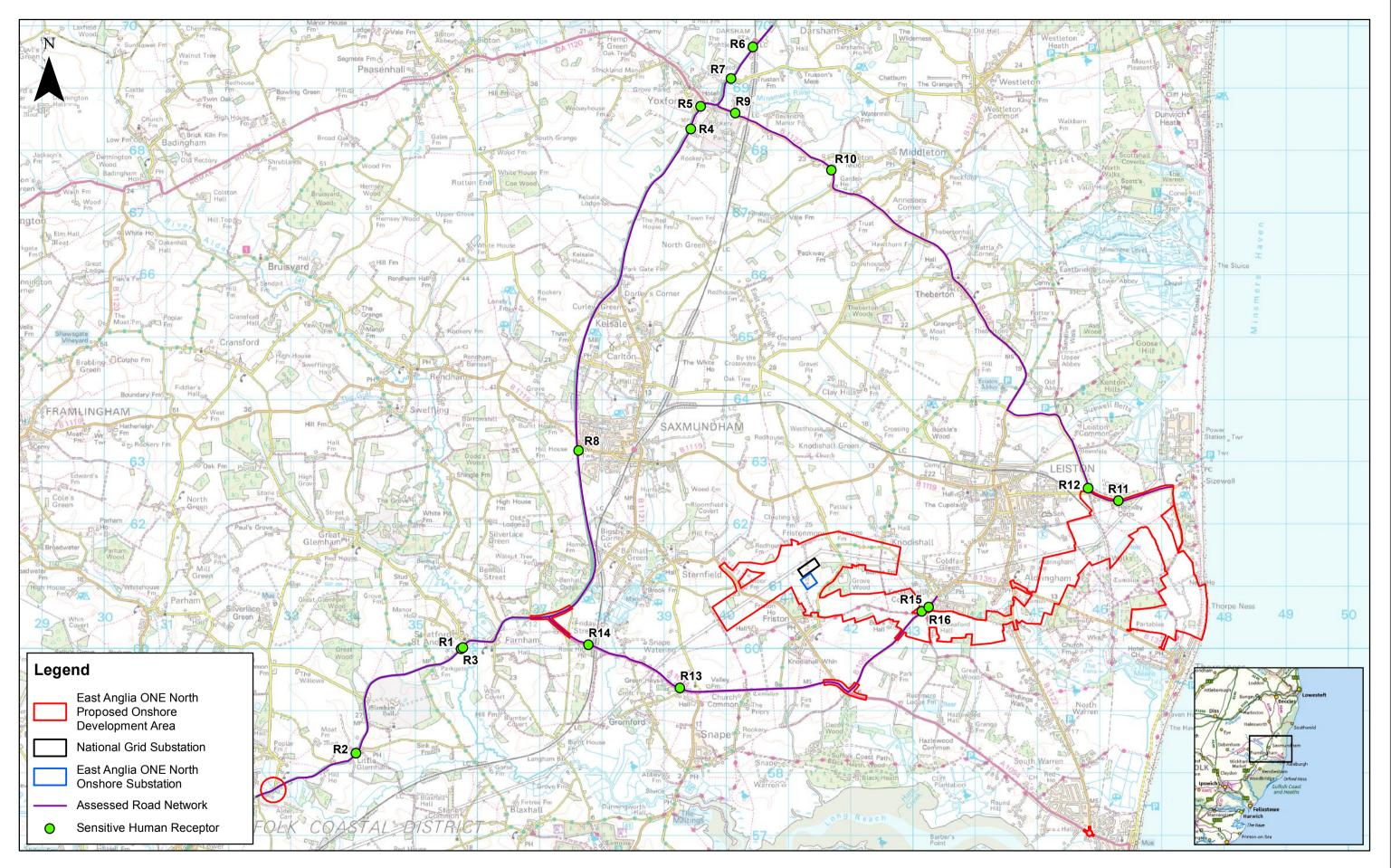
www.scottishpowerrenewables.com

This page is intentionally blank



							1:55,000	Km	East Anglia ONE North	Drg No	EA1N-DEV-DRG	-IBR-000392
					Prepared:	AB	Scale @ A3	0 1 2	Last Anglia ONL North	Rev	1	Coordinate System:
SCOTTISHPOWER	1	22/11/2018	AB	B First Issue.	Checked:	CG	Source: © Crown copyright a	nd database rights 2018. Ordnance Survey 0100031673. to the latest known information at the time of issue, and has been produced for your information only.	Air Quality Study Area	Date	22/11/18	
RENEWABLES	Rev	Date	Ву	Comment	Approved:	AH	Please consult with the SPR To the fullest extent permitte errors or omissions in the inf	Offshore GIS team to ensure the content is still current before using the information contained on this map. by law, we accept on responsibility or salling (whether in contract, tor (induing negligence) or otherwise in respect of any smallon contained in the map and shall not be lable for any loss, damage or expense caused by such errors or omissions.		Figure	19.1	OSGB36

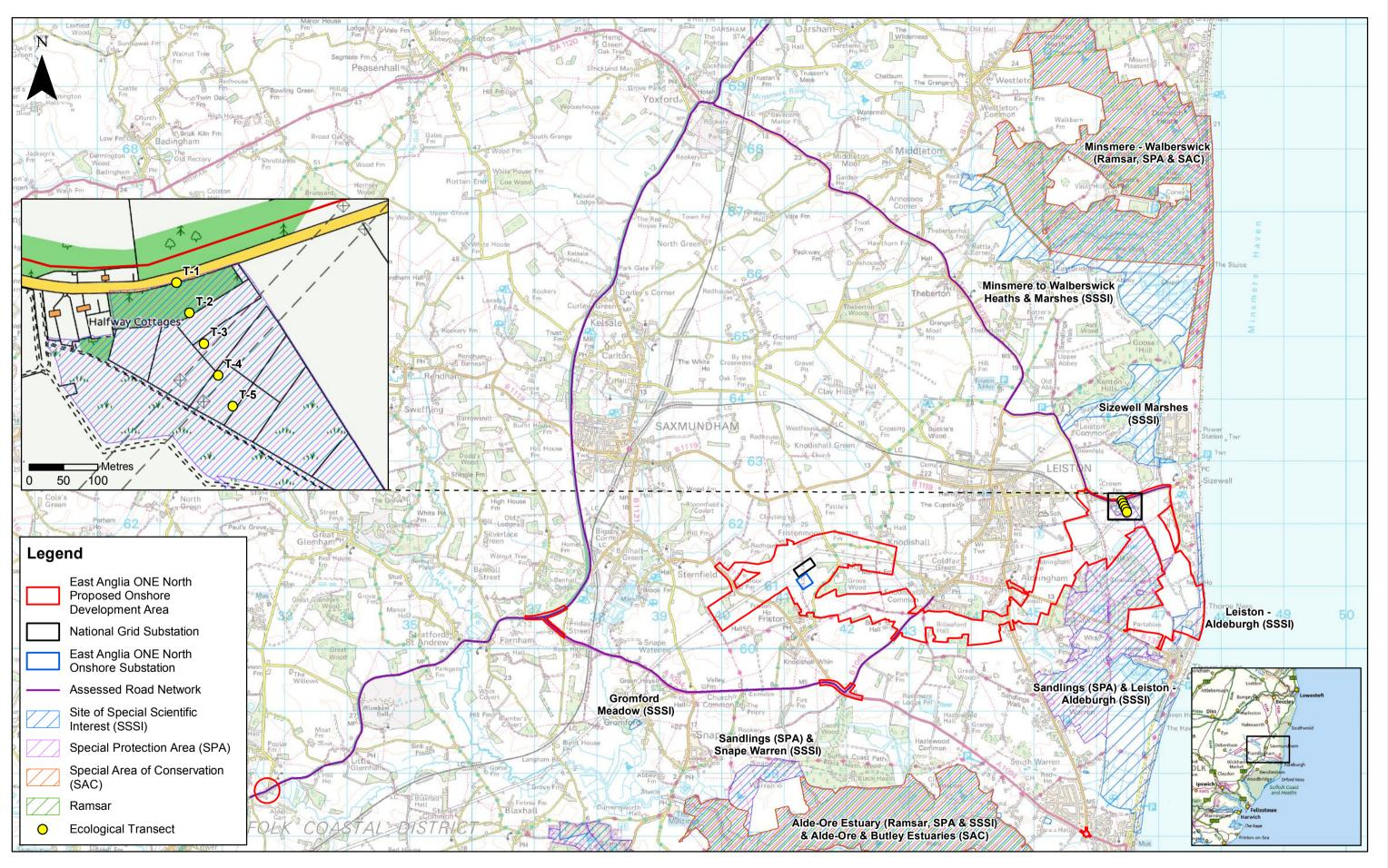
D:Box Sync/PB4842 EA 1N and 2/PB4842 EA 1N and 2 Team/E. TECHNICAL DATA/E03 GIS/EA1N/Figures/PEIR/Chapter\_19\_AirQuality/Fig\_19\_1\_EA1N\_StudyArea\_RH\_20181122.mxd



							1:55,000	Km	East Anglia ONE North
					Prepared:	AB	Scale @ A3	0 1 2	Last Anglia ONE North
SCOTTISHPOWER	1	22/11/2018	AB	First Issue.	Checked:	CG		I database rights 2018. Ordnance Survey 0100031673. the latest known information at the time of issue, and has been produced for your information only.	Sensitive Human Receptors
RENEWABLES	Rev	Date	Ву	Comment	Approved:		Please consult with the SPR (	fatore GIS team to ensure the content is still current before using the information contained on this map. If we we accept no responsibility or sality (whether in contract, but (r(noting negligence) or otherwise in respect of any nation contained in the map and shall not be liable for any loss, damage or expense caused by such errors or omissions.	

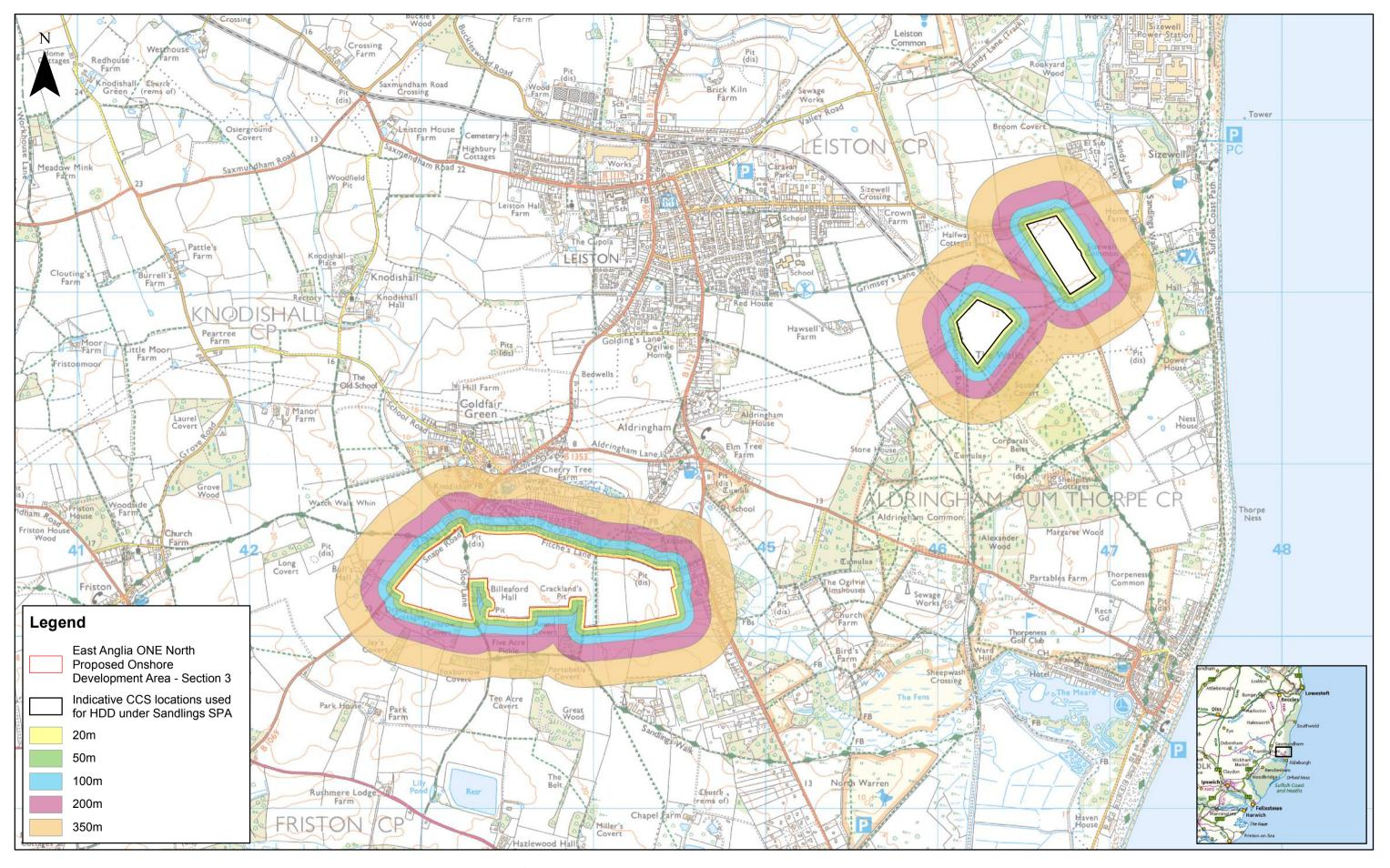
D:Box Sync/PB4842 EA 1N and 2/PB4842 EA 1N and 2 Team/E. TECHNICAL DATA/E03 GIS/EA1N/Figures/PEIR/Chapter\_19\_AirQuality/Fig\_19\_2\_EA1N\_HumanReceptors\_RH\_20181122.mxd

n	Drg No	EA1N-DEV-DRG	-IBR-000393
•	Rev	1	Coordinate System:
	Date	22/11/18	BNG Datum:
	Figure	19.2	OSGB36



								1:55,000	Km		East Anglia ONE North	Drg No	EA1N-DEV-DRG	G-IBR-000394
					Prepared	I: AE	B S	cale @ A3	0 1 2			Rev	1	Coordinate System:
SCOTTISHPOWER	1	22/11/201	8 A	B First Issue.	Checked	c c	G So Th	ource: © Natural England, 20	018. © Crown copyright and database rights 2018. Ordnance Survey 0100031673. to the latest known information at the time of issue, and has been produced for your informati	tion only.	Sensitive Ecological Receptors	Date	22/11/18	BNG Datum:
RENEWABLES	Rev	Date	B	y Comment	Approve	l: Ał	H em	lease consult with the SPR ( o the fullest extent permitted rrors or omissions in the info	Offshore GIS team to ensure the content is still current before using the information contained I by law, we accept no responsibility or liability (whether in contract, tort (including negligence) rmation contained in the map and shall not be liable for any loss, damage or expense caused	d on this map. ) or otherwise in respect of any d by such errors or omissions.		Figure	19.3	OSGB36

D.Box Sync/PB4842 EA 1N and 2/PB4842 EA 1N and 2 Team/E. TECHNICAL DATA/E03 GIS/EA1N/Figures/PEIR/Chapter\_19\_AirQuality/Fig\_19\_3\_EA1N\_EcologicalReceptors\_RH\_20181122.mxd



<b>**</b>					Prepared:	AB	1:20,000 Scale @ A3	0	0.5	Km 1	East Anglia ONE North
SCOTTISHPOWER	1	22/11/2018	AB	First Issue.	Checked:	CG	Source: © Crown copyright and database rights 2018. Ordnance Survey 0100031673. This map has been produced to the latest known information at the time of issue, and has been produced for your information only.			Construction Phase Dust Distar	
RENEWABLES	Rev	Date	Ву	Comment	Approved:	AH	To the fullest extent permitted	Offshore GIS team to ensure the con by law, we accept no responsibility or rmation contained in the map and sh	or lighility (whether in contract, tert	<ul> <li>information contained on this map.</li> <li>(including negligence) or otherwise in respect of any ge or expense caused by such errors or omissions.</li> </ul>	Boundaries

D.Box Syncl/PB4842 EA 1N and 2/PB4842 EA 1N and 2 Teamle. TECHNICAL DATALE03 GIS\EA1N\Figures\PEIR\Chapter\_19\_AirQuality\Fig\_19\_4\_EA1N\_DustDistance\_RH\_20181122.mxd

n	Drg No	EA1N-DEV-DRG	-IBR-000395
tanaa	Rev	1	Coordinate System:
tance	Date	22/11/18	BNG Datum:
	Figure	19.4	OSGB36