

East Anglia ONE North Offshore Windfarm

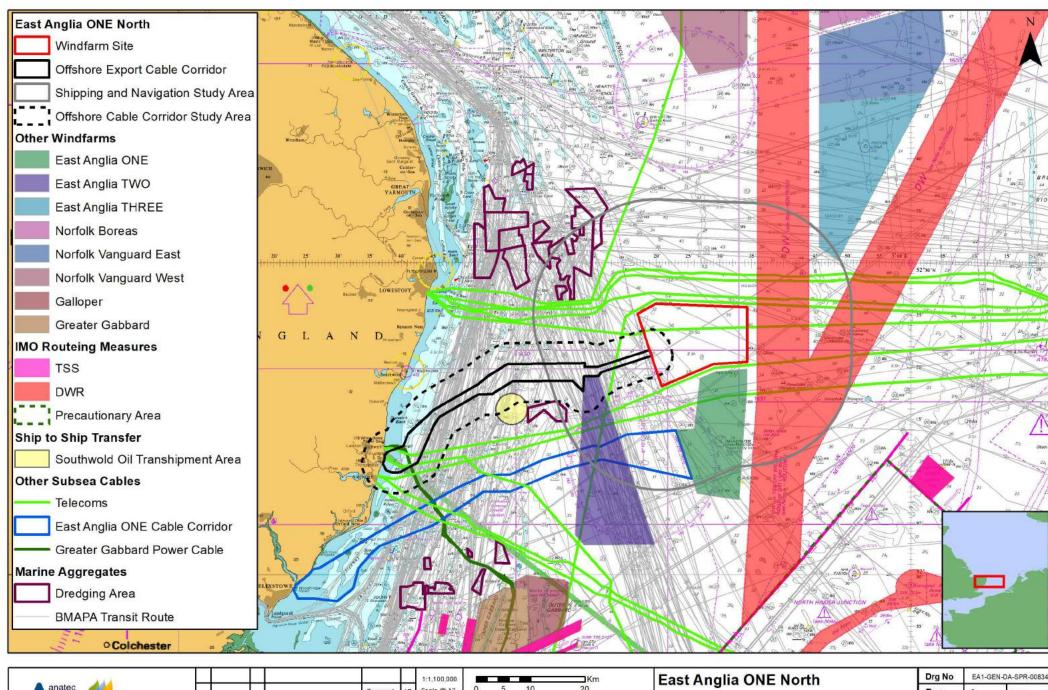
Chapter 14

Shipping and Navigation

Figures

Preliminary Environmental Information Volume 2

This page is intentionally blank



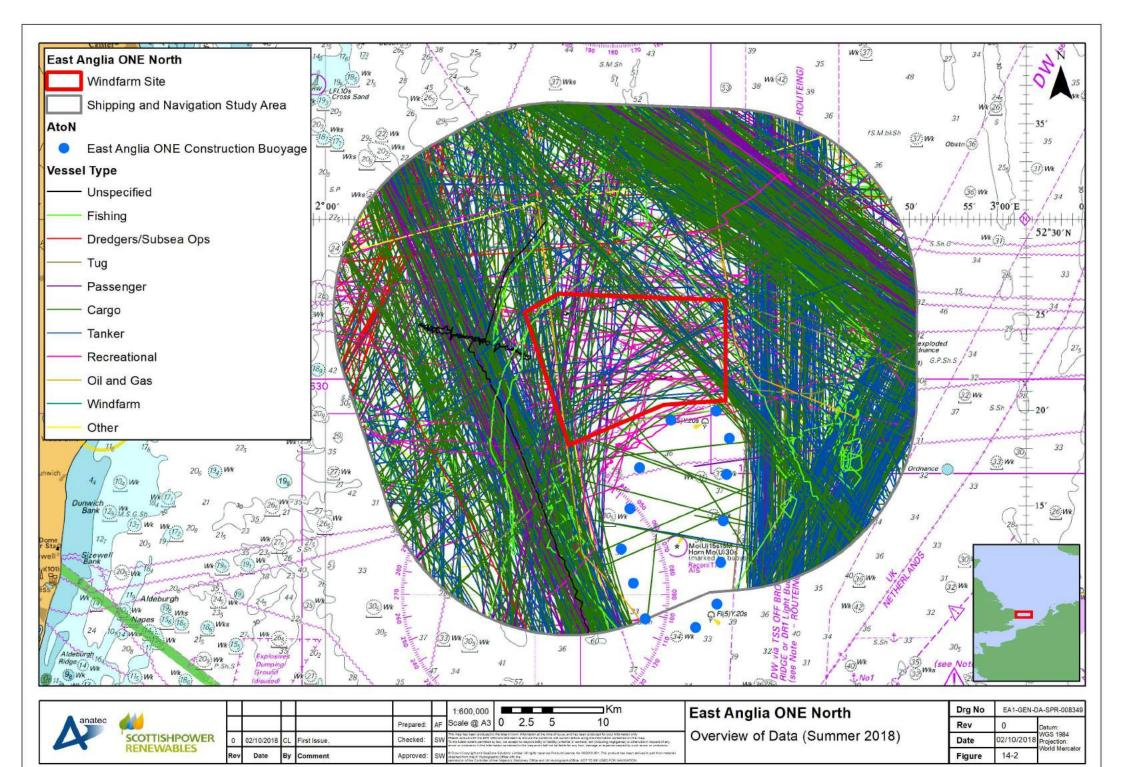


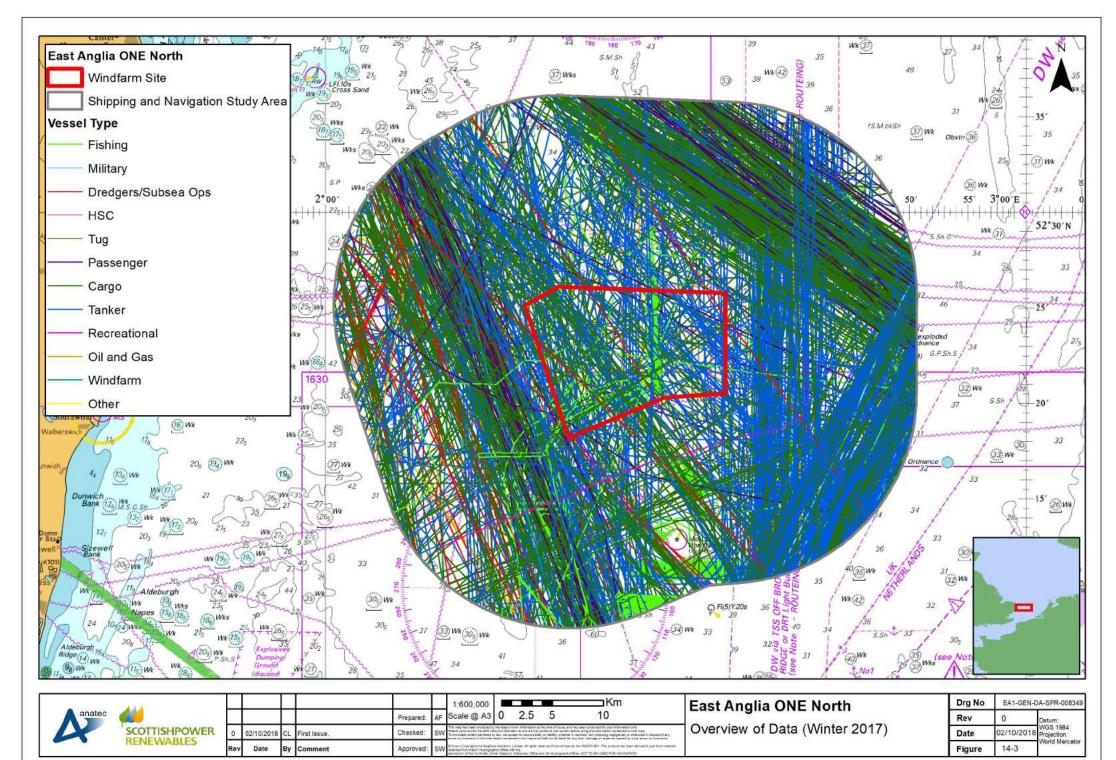
				Prepared:	AF	1:1,100,000 Scale @ A3	0	5	10	Km 20
0	01/10/2018	CL	First Issue.	Checked:	sw	This may have been produced to the base linear the formation of the land of such and fair plan produced by good information cody. This may have been produced by the second before the second of such and produced by the second of such and such as the second of such and such as the second of such as the seco				
Rev	Date	Ву	Comment	Approved:	sw	& Crown Gopylight and SeaZon dotal red from theUK Hydrograd permission of the Controller of H	e Splutions Limite to Office with the w Majorth's Stati	er. All rights reserv	et Product Liberos No. 00: Il Hydrogia (Ho.Office SO	CONTO BOY. This product has been delined in partition metarial. TITO SE USED FOR HAVIGATION.

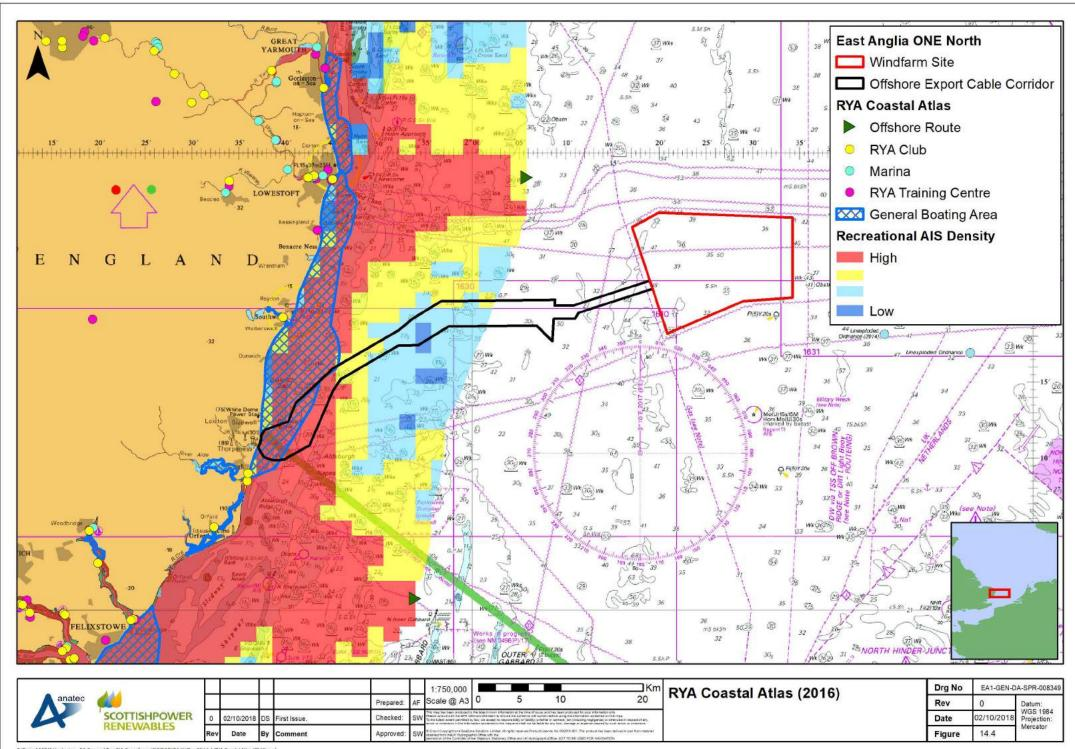
East Anglia ONE North

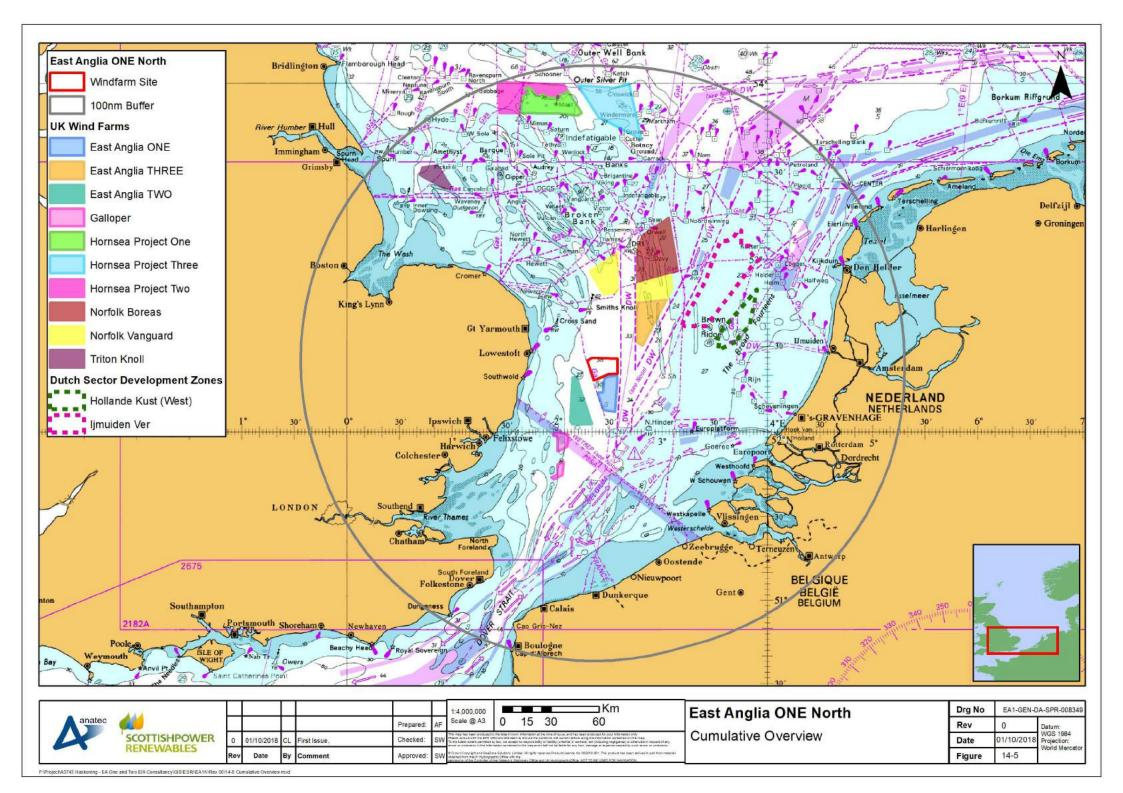
Navigational Features Overview

	Drg No	EA1-GEN-DA-SPR-008349				
	Rev	0	Datum:			
	Date	01/10/2018				
	Figure	14-1	World Mercator			









This page is intentionally blank