

East Anglia ONE North Offshore Windfarm

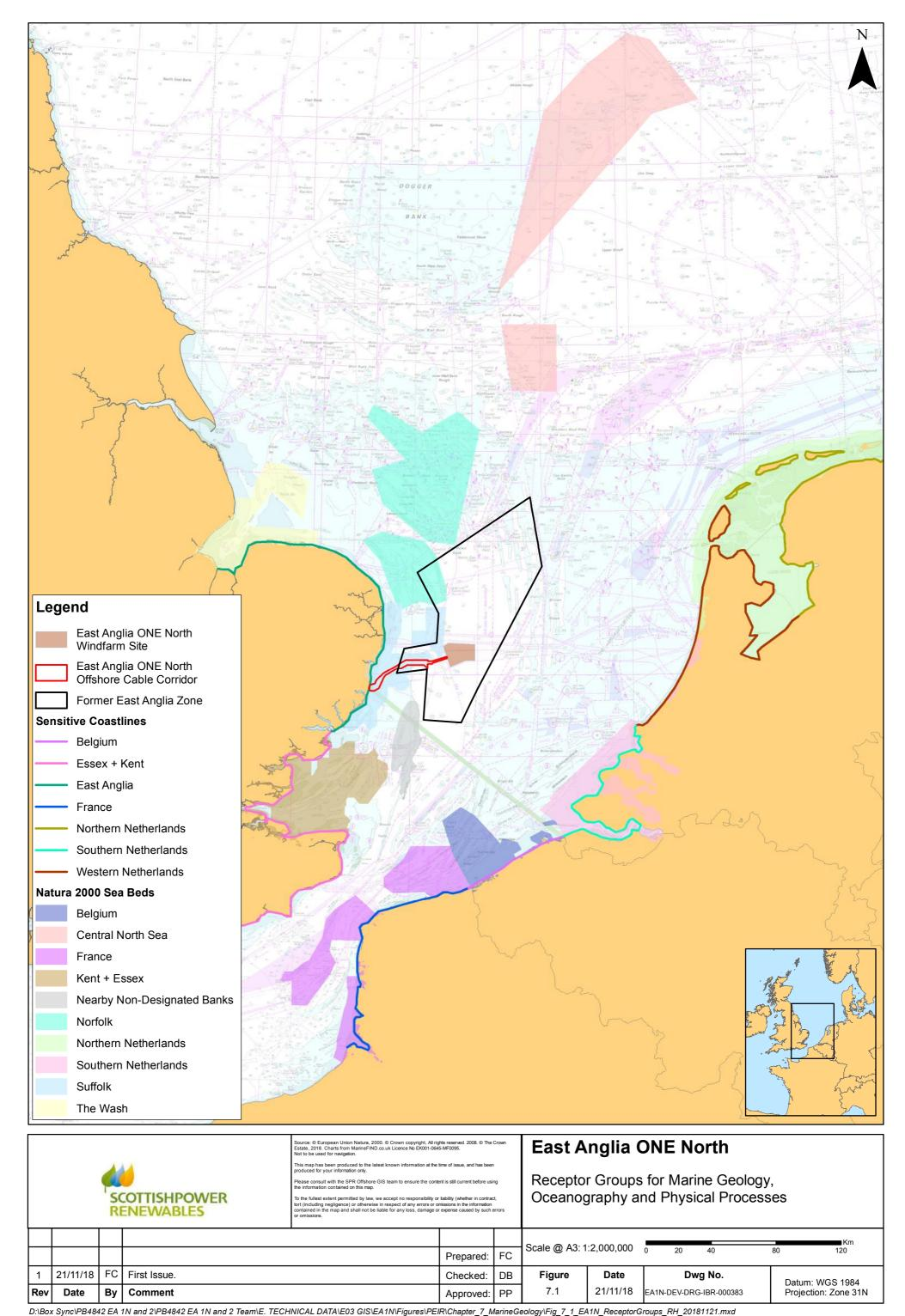
Chapter 7

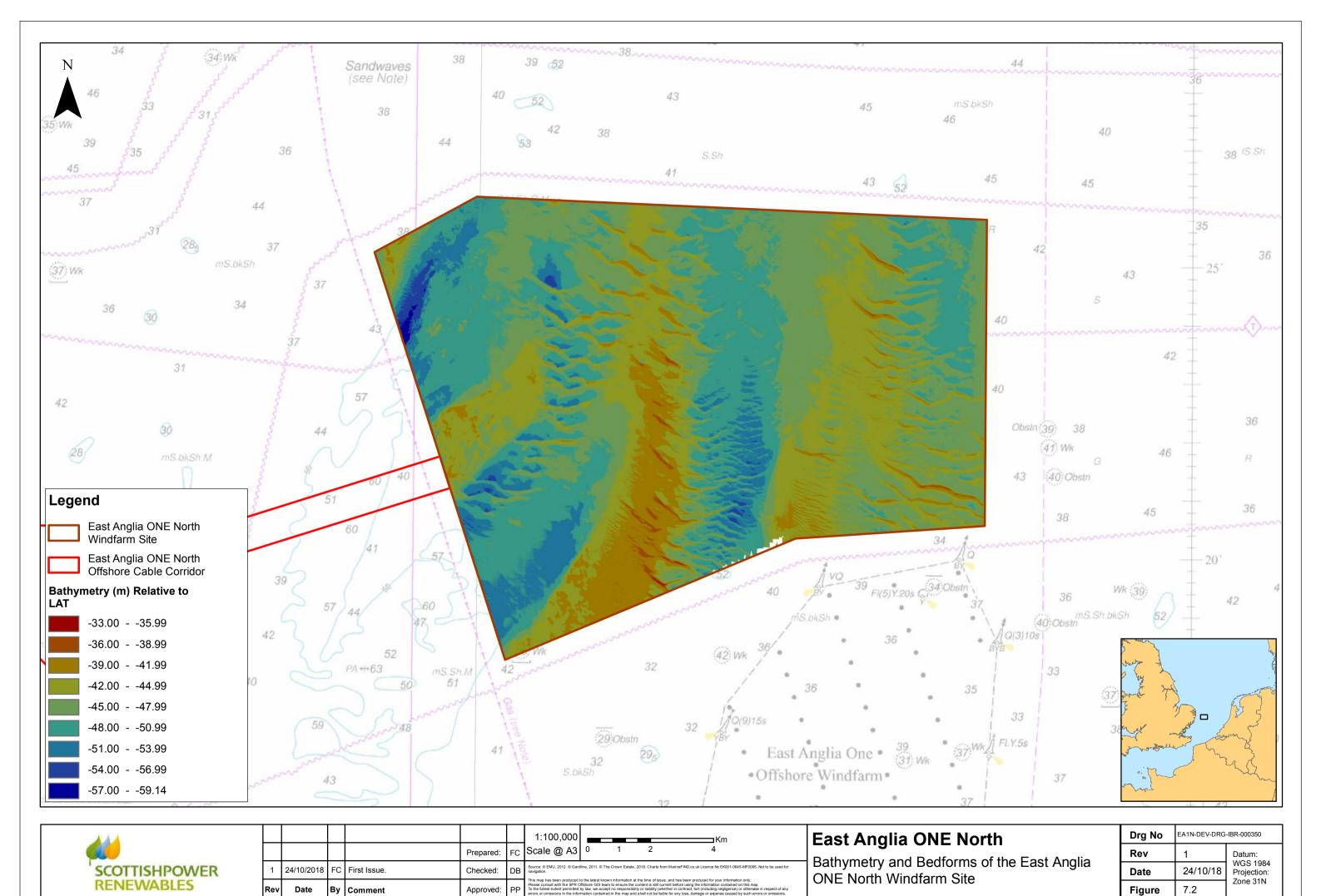
Marine Geology, Oceanography and Physical Processes

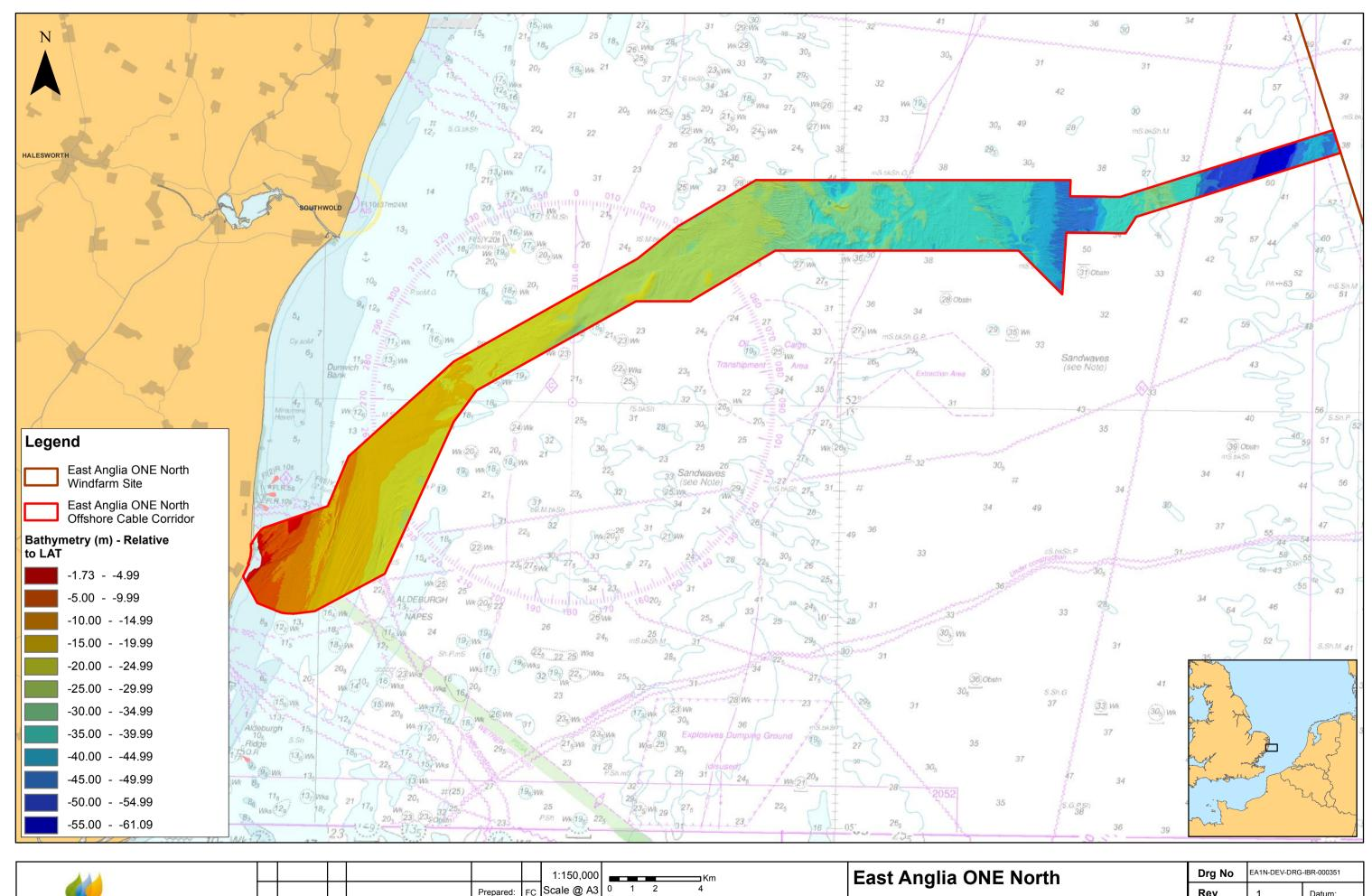
Figures

Preliminary Environmental Information Volume 2

This page is intentionally blank







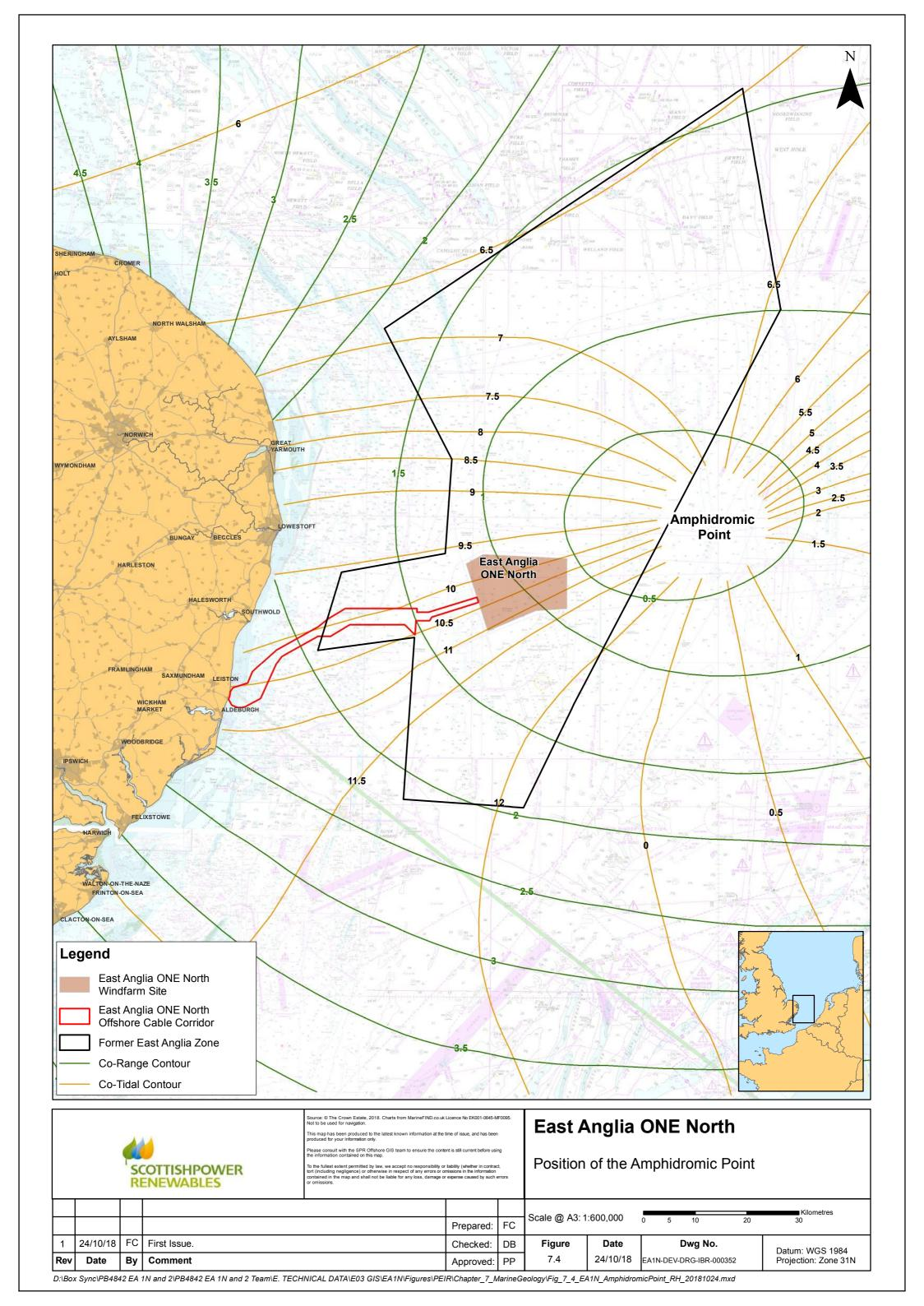
SCC	OTTISHPOWER
	NEWABLES

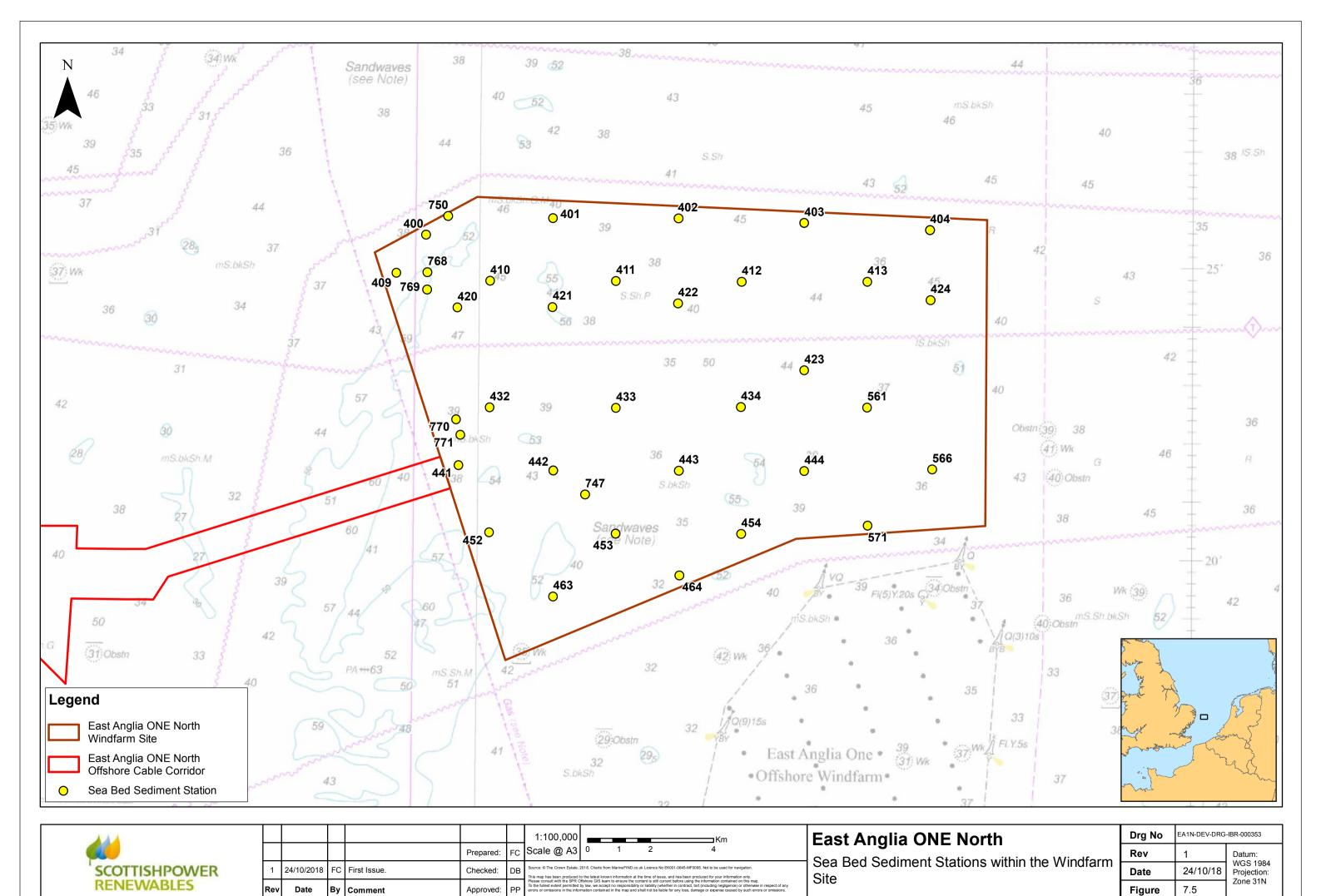
Rev	Date	Ву	Comment	Approved:	PP
1	24/10/2018	FC	First Issue.	Checked:	DB
				Prepared:	FC

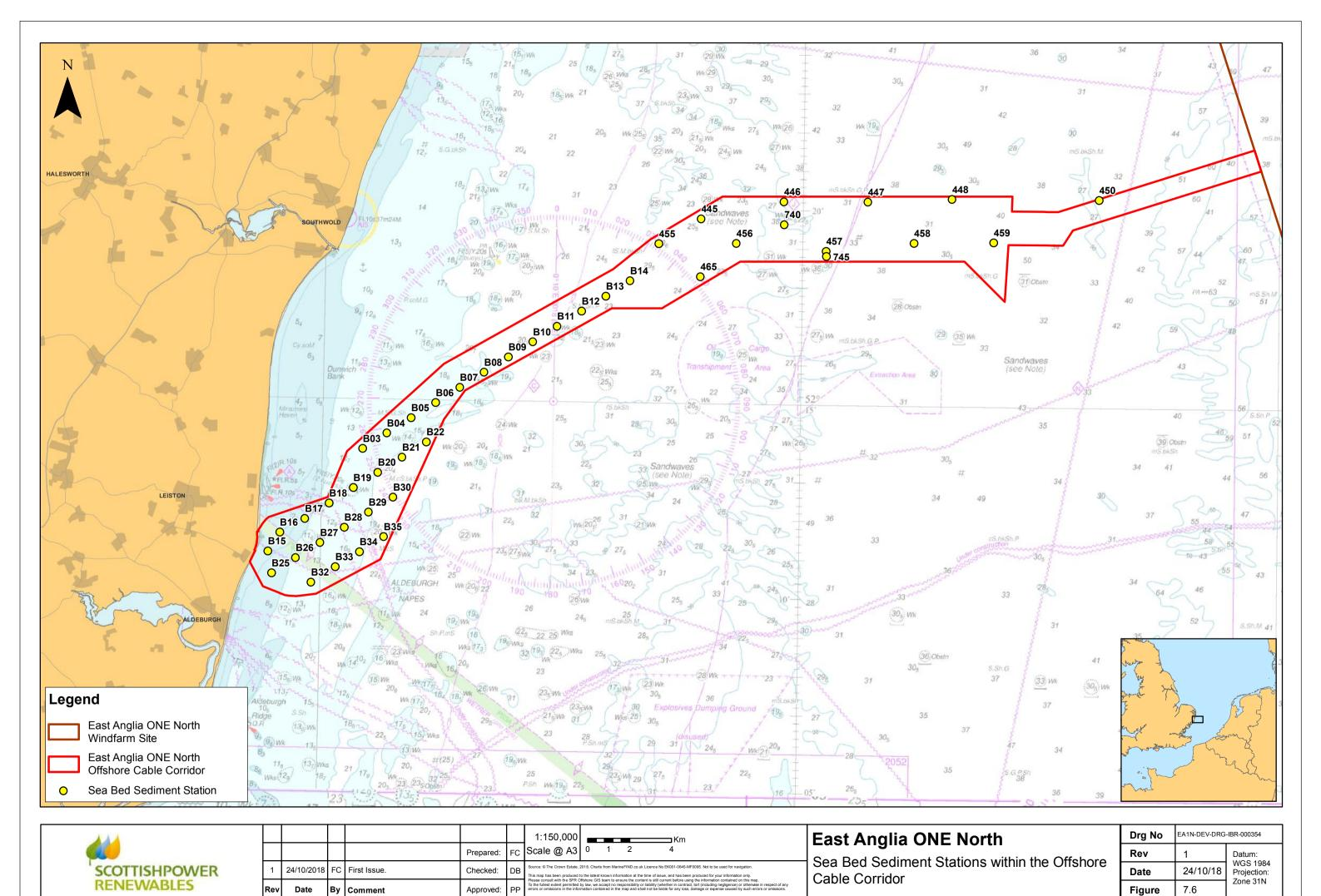
0	0	1	2	Km 4
201	8. © The C	rown Estate	e, 2018. Charts	from MarineFIND.co.uk Lic

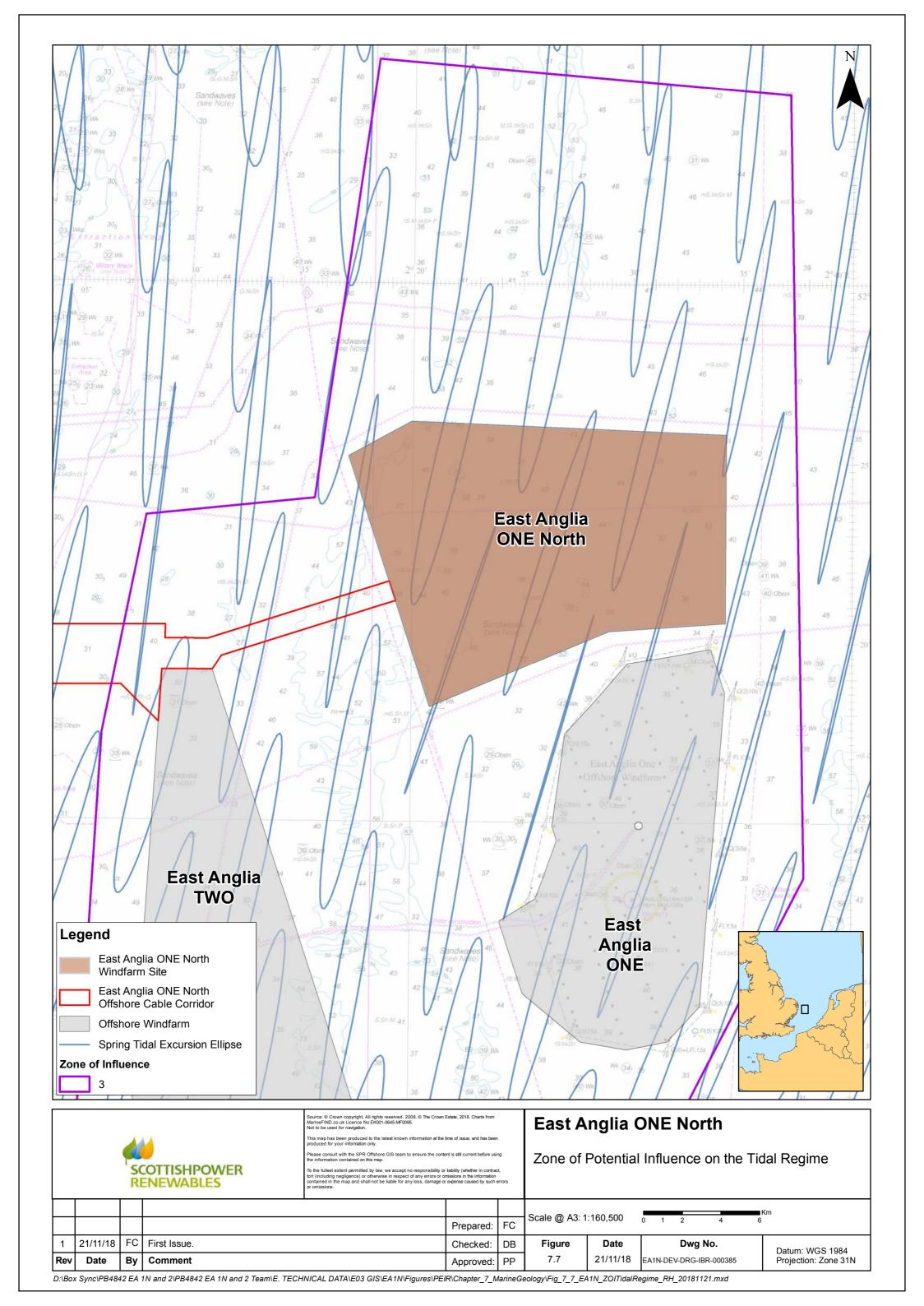
Bathymetry and Bedforms of the Offshore Cable Corridor

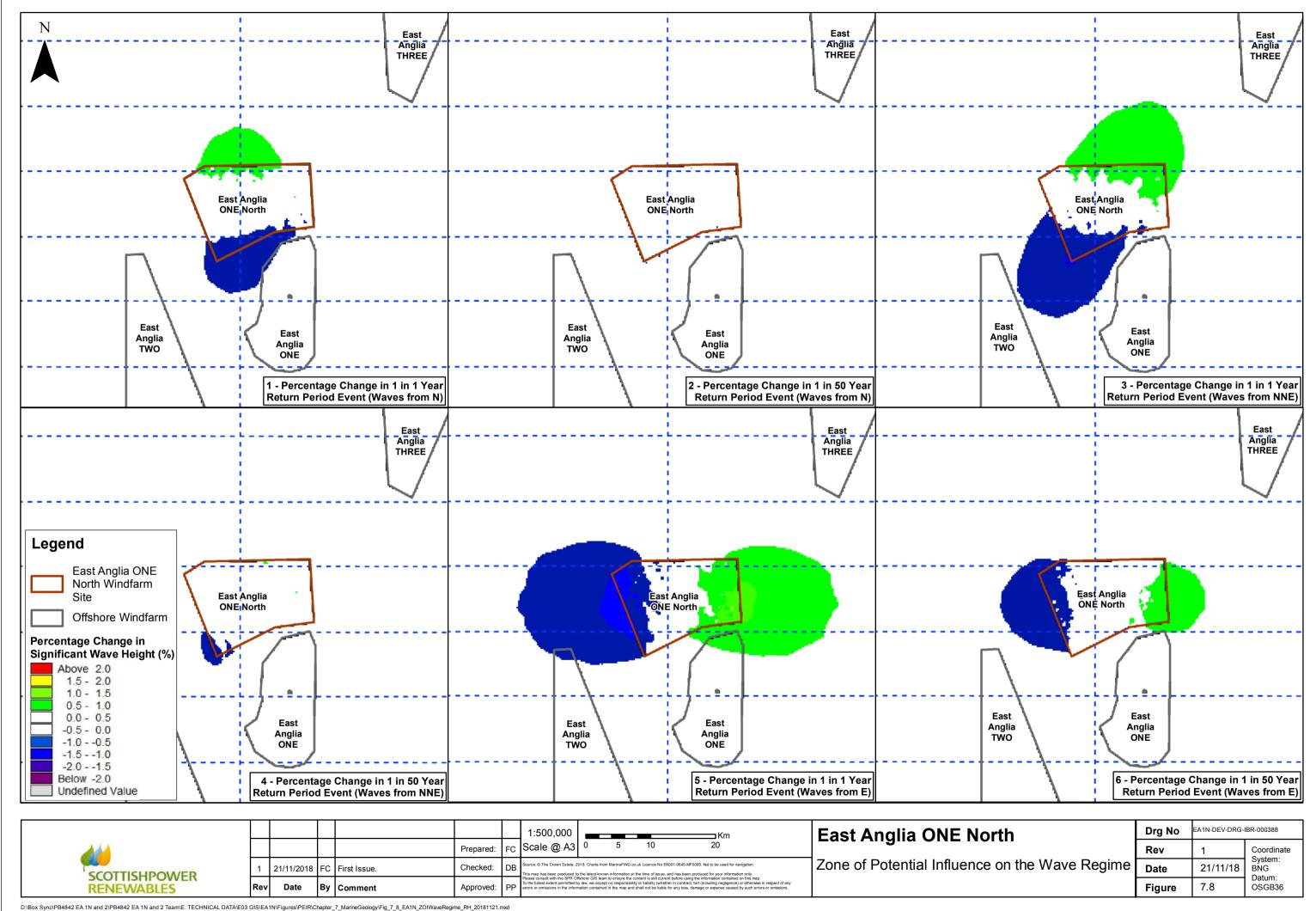
	Drg No	EA1N-DEV-DRG-IBR-000351		
9	Rev	1	Datum:	
	Date	24/10/18	WGS 1984 Projection:	
	Figure	7.3	Zone 31N	

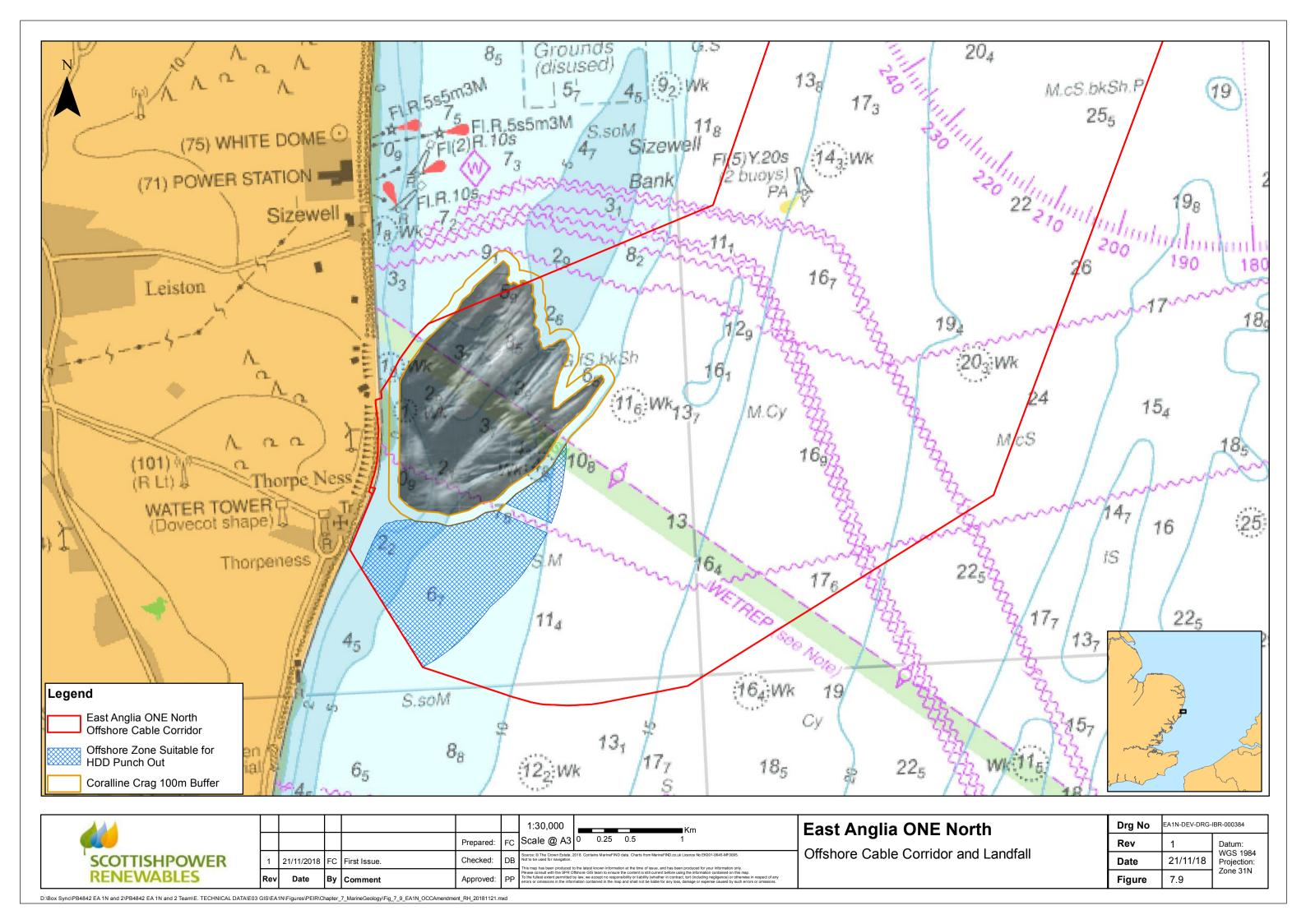


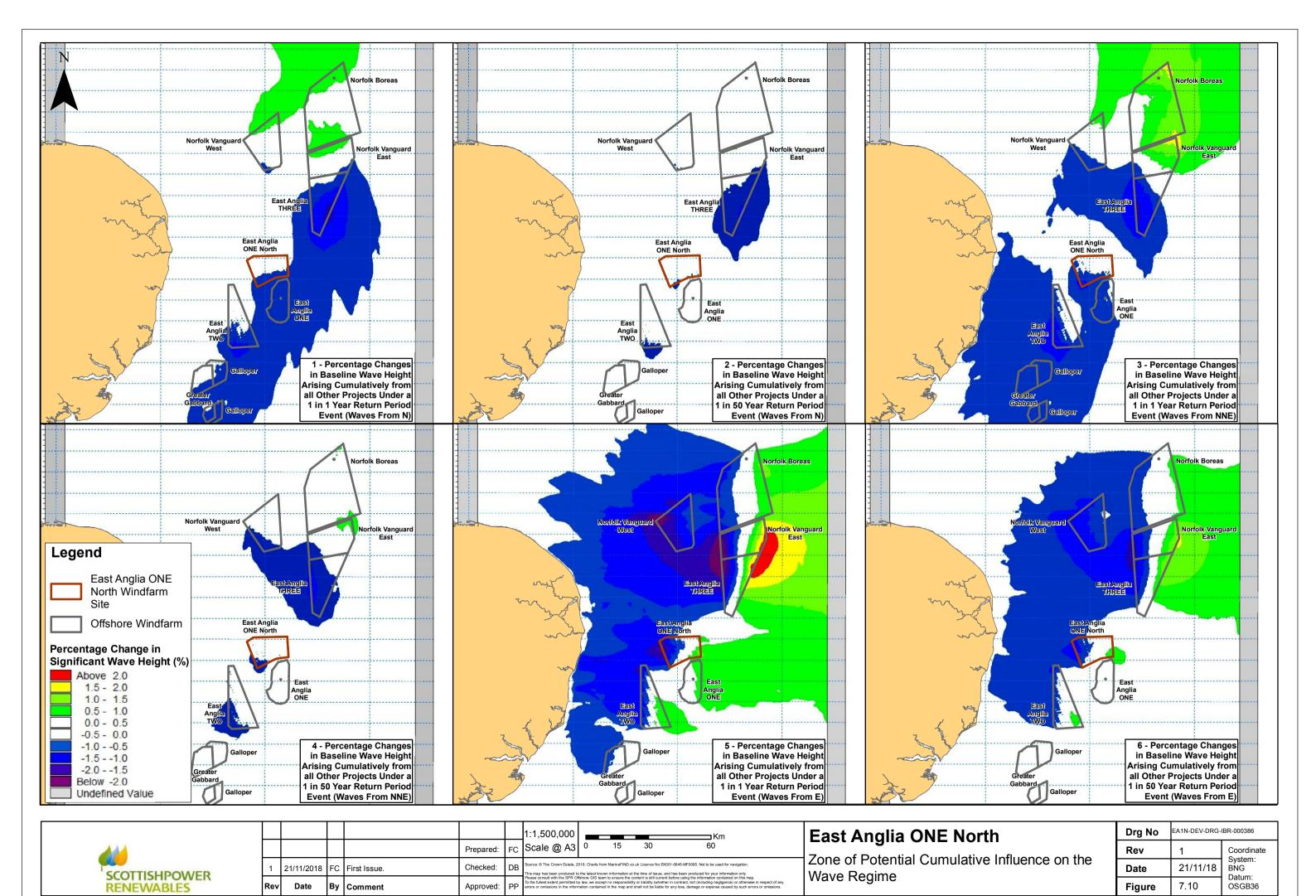


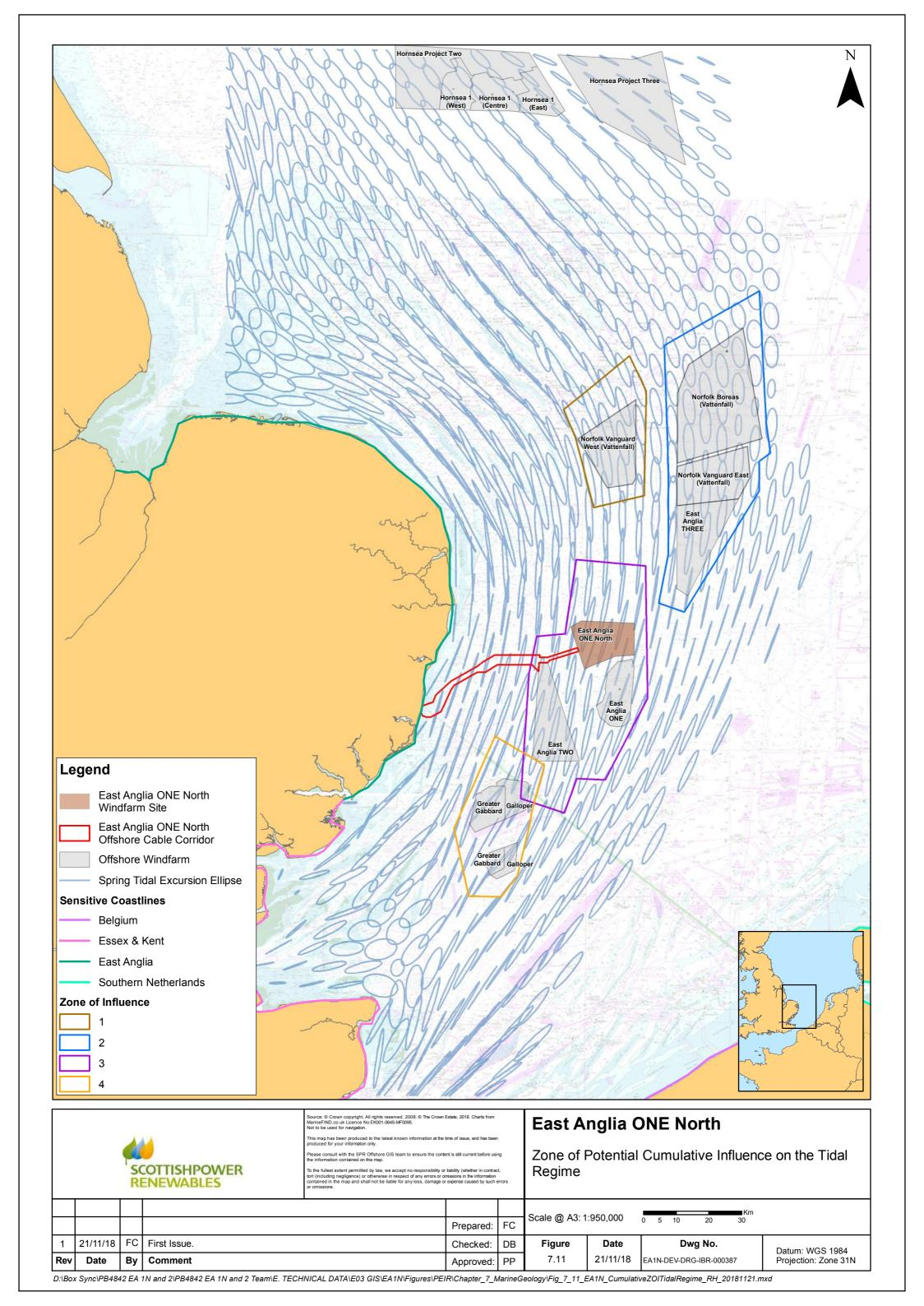












This page is intentionally blank